Kimmage to City Centre Core Bus Corridor Scheme


Compulsory Purchase Order 2023 (as modified by An Bord Pleanála 12th May 2025)

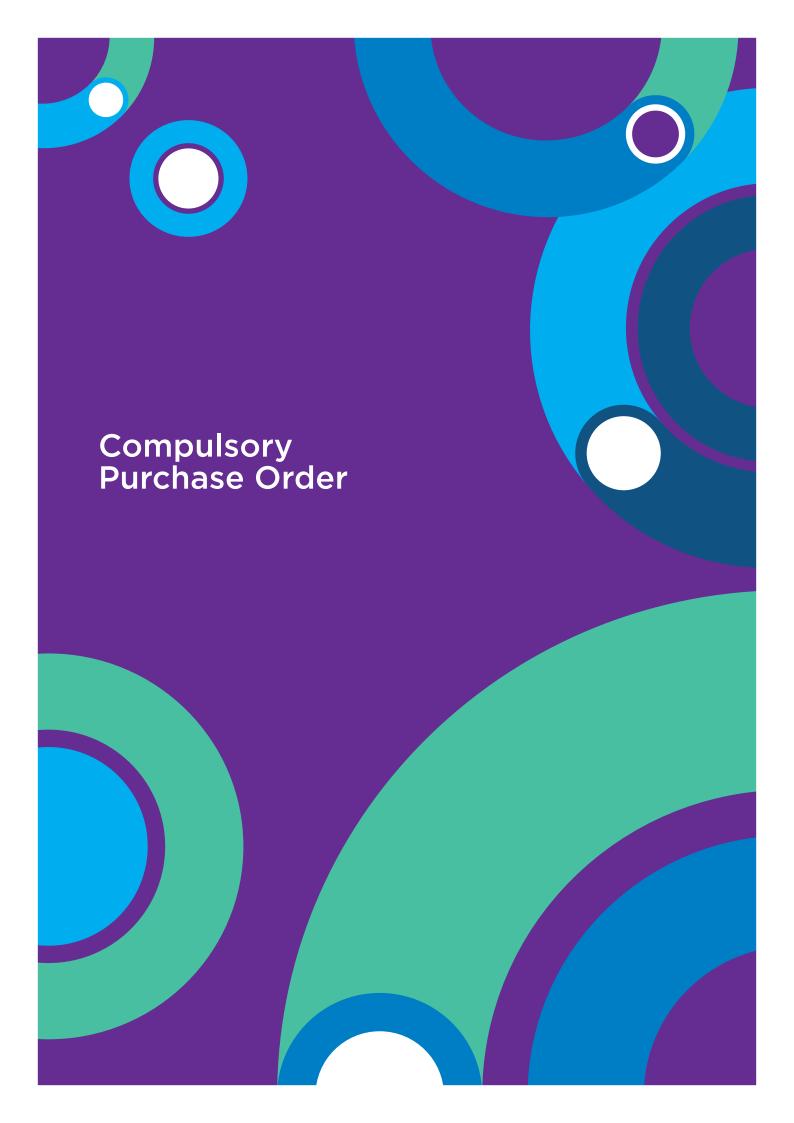
BUS CONNECTS

SUSTAINABLE TRANSPORT FOR A BETTER CITY.

## CONTENTS

1.	COMPULSORY PURCHASE ORDER & SCHEDULE	
	COMPULSORY PURCHASE ORDER	
	SCHEDULE PART I	Lands Being Permanently Acquired
	SCHEDULE PART II	Lands Being Temporarily Acquired
	SCHEDULE PART III (SECTION A)	Description of public rights of way to be extinguished
	SCHEDULE PART III (SECTION B)	Description of public rights of way to be restricted or otherwise interfered with
	SCHEDULE PART IV (SECTION A)	Description of private rights to be acquired
	SCHEDULE PART IV (SECTION B)	Description of private rights to be restricted or otherwise interfered with
	SCHEDULE PART IV (SECTION C)	Description of private rights to be temporarily restricted or otherwise interfered with
2.	OFFICIAL SEAL	







### Kimmage to City Centre Core Bus Corridor Scheme Compulsory Purchase Order 2023

(As modified by An Bord Pleanála on 12 May 2025)

National Transport Authority
Haymarket House
Haymarket
Dublin 7
D07 CF98

Tel: 01-879 8300 Fax: 01-879 8333

NOTE: strikethrough reflects the modifications made by An Bord Pleanála on 12 May 2025 (Reference No. ABP-317682-23)



National Transport Authority Údarás Náisúnta Iompair www.nationaltransport.ie

# Compulsory Acquisition of Land Kimmage to City Centre Core Bus Corridor Scheme Compulsory Purchase Order 2023

FORM OF COMPULSORY PURCHASE ORDER UNDER SECTION 76 OF AND THE THIRD SCHEDULE TO THE HOUSING ACT 1966 AS EXTENDED BY SECTION 10 OF THE LOCAL GOVERNMENT (NO. 2) ACT 1960 AND AMENDED BY THE PLANNING AND DEVELOPMENT ACT 2000 (AS AMENDED)

LOCAL GOVERNMENT (NO. 2) ACT, 1960 AND SECTION 213 OF THE PLANNING AND DEVELOPMENT ACT, 2000 (AS AMENDED), SECTION 184 OF THE LOCAL GOVERNMENT ACT 2001 AND SECTION 44 OF THE DUBLIN TRANSPORT AUTHORITY ACT 2008 (AS AMENDED).

WHEREAS in pursuance of Section 10 of the Local Government (No. 2) Act, 1960 as substituted by Section 86 of the Housing Act, 1966 as amended by Section 6 and the Second Schedule of the Roads Act, 1993, and Section 76 of the Housing Act 1966 and the Third Schedule thereto, and the Planning and Development Act, 2000 (as amended) and under Section 213 of the Planning and Development Act, 2000 (as amended), and Section 184 of the Local Government Act 2001 and Section 44 of the Dublin Transport Authority Act 2008 (as amended), the National Transport Authority (hereinafter referred to as the "NTA") have decided to effect the acquisition of the land to which this Order relates under the Housing Act, 1966 (as amended) and under the Planning and Development Act 2000 (as amended):

#### NOW THEREFORE it is hereby ordered that:

- 1. Subject to the provisions of this Order, the NTA are hereby authorised:
  - a. to acquire compulsorily for the purpose of the construction of the Kimmage to City Centre Core Bus Corridor Scheme together with all ancillary and consequential works associated therewith for the purpose of facilitating public transport and cycle facilities. The Kimmage to City Centre Core Bus Corridor

Scheme is routed along the R817 Kimmage Road Lower and the R137 Harold's Cross Road, Clanbrassil Street Upper and Lower and New Street South, with other elements between Sundrive Road and Mount Argus View, at the junction of Harold's Cross Road with Kenilworth Park, at the junction of Ravensdale Park and Poddle Park, and at the junction of Derravaragh Road and Corrib Road, all in the County of Dublin and within the Dublin City Council (DCC) administrative areas, for the purposes of facilitating public transport, and together with all ancillary and consequential works associated therewith, the lands described in Part I and Part II of the Schedule hereto which land is shown grey on the maps, Drawing Nos. 0011-DM-0001, 0011-DM-0002, 0011-DM-0003, 0011-DM-0004, 0011-DM-0005 and 0011-DM-0006, and marked "Kimmage to City Centre Core Bus Corridor Scheme, Compulsory Purchase Order 2023", and sealed with the seal of the NTA and deposited at the offices of the NTA (hereinafter referred to as "the deposited maps"),

- b. to extinguish the public rights of way described in Part III (Section A) of the Schedule hereto by order made after the acquisition of the land, where the said public rights of way are over the land so acquired or any part thereof, or over land adjacent to or associated with the land so acquired or any part thereof,
- c. to restrict or otherwise interfere with the public rights of way described in Part III (Section B) of the Schedule hereto,
- d. to acquire the private rights described in Part IV (Section A) of the Schedule hereto,
- e. to restrict or otherwise interfere with the private rights described in Part IV (Section B) of the Schedule hereto,
- f. to temporarily restrict or otherwise interfere with the private rights described in Part IV (Section C) of the Schedule hereto.
- 2. The land described in Part I of the Schedule hereto and coloured grey on the said deposited maps is land being permanently acquired other than land consisting of a house or houses unfit for human habitation and not capable of being rendered fit for human habitation at reasonable expense.
- 3. The land described in Part II of the Schedule hereto and coloured grey on the said deposited maps is land being temporarily acquired other than land consisting of a house or houses unfit for human habitation and not capable of being rendered fit for human habitation at reasonable expense.
- 4. Subject to any necessary adaptation, the provisions of:
  - a. the Land Clauses Acts, (except Sections 127 to 132 of the Land Clauses Consolidation Act, 1845, and Article 20 of the Second Schedule to the Housing of the Working Classes Act, 1890), and
  - b. the Acquisition of Land (Assessment of Compensation) Act, 1919, as amended by the Acquisition of Land (Reference Committee) Act, 1925, the Property Values (Arbitrations and Appeals) Act, 1960, and the Local Government (Planning and Development) Acts, 1963 as applied by Section 265(3) of the

Planning and Development Act, 2000 and as amended by Section 48 of the Planning and Development (Strategic Infrastructure) Act 2006.

as modified by the Third Schedule to the Housing Act, 1966, are hereby incorporated in this Order and the provisions of those Acts shall apply accordingly.

5. The Order may be cited as the:

"Kimmage to City Centre Core Bus Corridor Scheme, Compulsory Purchase Order 2023"

#### **SCHEDULE**

#### Part I

#### Lands Being Permanently Acquired

Land other than land consisting of a house or houses unfit for human habitation and not capable of being rendered fit for human habitation at reasonable expense.

#### Part II

#### Lands Being Temporarily Acquired

Land other than land consisting of a house or houses unfit for human habitation and not capable of being rendered fit for human habitation at reasonable expense.

#### Part III (Section A)

Description of public rights of way to be extinguished.

#### Part III (Section B)

Description of public rights of way to be restricted or otherwise interfered with.

#### Part IV (Section A)

Description of private rights to be acquired.

#### Part IV (Section B)

Description of private rights to be restricted or otherwise interfered with.

#### Part IV (Section C)

Description of private rights to be temporarily restricted or otherwise interfered with.



#### **SCHEDULE**

#### **PART I**

#### **Lands Being Permanently Acquired**

#### **Lands Being Permanently Acquired**

Number on	Quantity,	Description, and situation of land	Owners or Reputed Owners	Lessees or Reputed Lessees	Occupiers
map					_
deposited at					
NTA					
1001(1).1a	Area (Ha):	0.05638	Dublin City Council,	None	Owner(s)
	Area (m2):	563.8	Civic Offices,		
	Description:	Access Road	Wood Quay,		
	County:	Dublin	Dublin 8,		
	Address:	Cark Park and rear access road off	D08 RF3F		
		Sundrive Road, Dublin 12			
			Mr. Noel O'Gara,		Artybaker,
			Ballinahowen Court,		161 Kimmage Road Lower,
			Athlone,		Terenure,
			Co. Westmeath		Dublin 6W,
					D6WV201
			Mrs. Naramon O'Gara,		Electricity Supply Board,
			Ballinahowen Court,		ESB Head Office,
			Athlone,		27 Fitzwilliam Street Lower,
			Co. Westmeath		Dublin 2,
					D02KT92

#### **Lands Being Permanently Acquired**

		1		
Area (Ha): Area (m2): Description: County: Address:	0.05638 563.8 Access Road Dublin Cark Park and rear access road off Sundrive Road, Dublin 12			Emerald Invest AB, c/o Chris Van Der Lee & Associates Solicitors, 9-10 Eustace Street, Dublin 2  Fund Star Properties Ltd., 1 Terenure Place, Terenure, Dublin 6W  HBN Design Ltd., 94 Annamoe Terrace, Cabra, Dublin 7,
<i>I</i>	Area (m2): Description: County:	Area (m2): 563.8 Description: Access Road Dublin Address: Cark Park and rear access road off	Area (m2): 563.8  Description: Access Road  County: Dublin  Address: Cark Park and rear access road off	Area (m2): 563.8 Description: Access Road County: Dublin Address: Cark Park and rear access road off

#### **Lands Being Permanently Acquired**

Number on	Quantity,	Description, and situation of land	Owners or Reputed Owners	Lessees or Reputed Lessees	Occupiers
map deposited at NTA					
1001(1).1a (cont'd)	Area (Ha): Area (m2): Description: County: Address:	0.05638 563.8 Access Road Dublin Cark Park and rear access road off Sundrive Road, Dublin 12			Jian Yong Pan, 93 The Maltings, Bray, Co. Wicklow  Jumbo Wok, 7 Sundrive Road, Dublin 12, D12FH36  Kimmage Hardware, c/o Michael Doyle & John Pullen, 9 Sundrive Road, Harolds Cross, Dublin 12, D12FH36

#### **Lands Being Permanently Acquired**

Number on	Quantity,	Description, and situation of land	Owners or Reputed Owners	Lessees or Reputed Lessees	Occupiers
map	• •	•	•	•	-
deposited at					
NTA					
1001(1).1a	Area (Ha):	0.05638			Mr. Camillus Slevin,
(cont'd)	Area (m2):	563.8			Glebe,
	Description:	Access Road			Rathmoylon,
	County:	Dublin			Co. Meath
	Address:	Cark Park and rear access road off			
		Sundrive Road, Dublin 12			
					Mr. Greg Muldowney,
					Gallery Art A Tac,
					23 Sundrive Road,
					Kimmage,
					Dublin 12
					Mr. Hugh McCarthy,
					Hugh Mccarthy & Associates,
					163 Kimmage Road Lower,
					Dublin 6w,
					D6WF512

#### **Lands Being Permanently Acquired**

Number on	Quantity, Description, and situation of land		Owners or Reputed Owners	<b>Lessees or Reputed Lessees</b>	Occupiers
map					
deposited at					
NTA					
1001(1).1a	Area (Ha):	0.05638			Mr. Kenneth Lawford,
(cont'd)	Area (m2):	563.8			5 Sundrive Road,
	Description:	Access Road			Dublin 12
	County:	Dublin			
	Address:	Cark Park and rear access road off			
		Sundrive Road, Dublin 12			
		,			
					Mr. Michael Hayes,
					Michael Hayes & Co.,
					1 Sundrive Road,
					Dublin 12,
					D12FEX6
					Mr. Peter Doyle,
					9 Sundrive Road,
					Crumlin,
					Dublin 12

#### **Lands Being Permanently Acquired**

Number on	Quantity,	Description, and situation of land	Owners or Reputed Owners	<b>Lessees or Reputed Lessees</b>	Occupiers
map					
deposited at					
NTA					
1001(1).1a	Area (Ha):	0.05638			Mr. Richard Hogan,
(cont'd)	Area (m2):	563.8			9 Eaton Road,
	Description:	Access Road			Terenure,
	County:	Dublin			Dublin 6
	Address:	Cark Park and rear access road off			
		Sundrive Road, Dublin 12			
					Mrs. Mary Lawford,
					5 Sundrive Road,
					Dublin 12
					Naturhouse Health Ltd.,
					165 Kimmage Road Lower,
					Kimmage,
					Dublin 6W,
					D6W HH57

#### **Lands Being Permanently Acquired**

Number on	Quantity, D	escription, and situation of land	Owners or Reputed Owners	Lessees or Reputed Lessees	Occupiers
map deposited at NTA					
1001(1).1a (cont'd)	Area (m2): Description: County: Address:	0.05638 563.8 Access Road Dublin Cark Park and rear access road off Sundrive Road, Dublin 12			Nedmac Property Management Ltd., 4 South Great George's Street Dublin 2  New York Pressing and Cleaning Co. Ltd, Trinity House, Charleston Road, Ranelagh, Dublin 6, D06C8X4  Office of Public Works, Head Office, Jonathan Swift Street, Trim, Co. Meath, C15 NX36

#### **Lands Being Permanently Acquired**

Number on	Quantity,	Description, and situation of land	Owners or Reputed Owners	Lessees or Reputed Lessees	Occupiers
map deposited at NTA					
1001(1).1a	Area (Ha):	0.05638			Paddy Power Betfair Ltd.,
(cont'd)	Area (m2):	563.8			Betfair,
	Description:	Access Road			Power Tower Unit 1-4,
	County:	Dublin			Belfield Office Park,
	Address:	Cark Park and rear access road off			Beech Hill Road,
		Sundrive Road, Dublin 12			Clonskeagh,
					Dublin 4,
					D04V972
					Qiu Ping Lin,
					93 The Maltings,
					Bray,
					Co. Wicklow
					Rickyna Hair Salon,
					5 Sundrive Road,
					Harolds Cross,
					Dublin 12,
					D12VCW0

#### **Lands Being Permanently Acquired**

Number on	Quantity,	Description, and situation of land	Owners or Reputed Owners	<b>Lessees or Reputed Lessees</b>	Occupiers
map					
deposited at NTA					
1001(1).1a	Area (Ha):	0.05638			Semone Eppel,
(cont'd)	Area (m2):	563.8			c/o 11 & 13 Sundrive Road,
	Description:	Access Road			Dublin 12
	County:	Dublin			
	Address:	Cark Park and rear access road off			
		Sundrive Road, Dublin 12			
					Sherry Fitzgerald,
					3 Sundrive Road,
					Dublin 12,
					D12V9HV
					Signature Trustee Services
					Ltd.,
					Father Mathew Hall,
					131 Church Street,
					Dublin 7

#### **Lands Being Permanently Acquired**

Number on	Quantity,	Description, and situation of land	Owners or Reputed Owners	Lessees or Reputed Lessees	Occupiers
map					
deposited at					
NTA					
1001(1).1a	Area (Ha):	0.05638			Sue Ryder Foundation
(cont'd)	Area (m2):	563.8			(Ireland) CLG,
	Description:	Access Road			Sue Ryder House,
	County:	Dublin			Ballyroan,
	Address:	Cark Park and rear access road off			Portlaoise,
		Sundrive Road, Dublin 12			Co. Laois
					The Estate of Joy Ordman,
					deceased,
					c/o Shoshana Khan & Semone
					Eppel,
					1 Hive Road,
					Bushy Heath,
					Hearts,
					London,
					WD23 1JG
					The Occupier,
					1st Floor,
					163 Kimmage Road Lower,
					Kimmage,
					Dublin 6W

#### **Lands Being Permanently Acquired**

Number on map deposited at	Quantity,	Description, and situation of land	Owners or Reputed Owners	Lessees or Reputed Lessees	Occupiers
NTA					
1001(1).1a (cont'd)	Area (Ha): Area (m2): Description: County:	0.05638 563.8 Access Road Dublin			The Occupier, 1st Floor, 167 Kimmage Road Lower, Dublin 6W
	Address:	Cark Park and rear access road off Sundrive Road, Dublin 12			The Occupier, 1st Floor,
					3 Sundrive Road, Harolds Cross, Dublin 12
					The Occupier, 1st Floor, 9 Sundrive Road, Harolds Cross, Dublin 12

#### **Lands Being Permanently Acquired**

Number on	Quantity,	Description, and situation of land	Owners or Reputed Owners	Lessees or Reputed Lessees	Occupiers
map deposited at NTA					
1001(1).1a (cont'd)	Area (Ha): Area (m2): Description: County: Address:	0.05638 563.8 Access Road Dublin Cark Park and rear access road off Sundrive Road, Dublin 12			The Occupier, 2nd Floor, 163 Kimmage Road Lower, Kimmage, Dublin 6W  The Occupier, 2nd Floor, 167 Kimmage Road Lower, Dublin 6W  The Occupier, 2nd Floor, 3 Sundrive Road, Harolds Cross, Dublin 12

#### **Lands Being Permanently Acquired**

Number on	Quantity,	Description, and situation of land	Owners or Reputed Owners	<b>Lessees or Reputed Lessees</b>	Occupiers
map					
deposited at					
NTA	A (TT.)	0.05620			TTI O :
1001(1).1a	Area (Ha):	0.05638			The Occupier,
(cont'd)	Area (m2):	563.8			2nd Floor,
	Description:	Access Road			9 Sundrive Road,
	County:	Dublin			Harolds Cross,
	Address:	Cark Park and rear access road off			Dublin 12
		Sundrive Road, Dublin 12			
		,			
					The Occupier,
					5a Sundrive Road,
					Dublin 12,
					D12KV44
					The Occupier,
					5b Sundrive Road,
					Dublin 12,
					D12WR94

#### **Lands Being Permanently Acquired**

Number on	Quantity,	Description, and situation of land	Owners or Reputed Owners	Lessees or Reputed Lessees	Occupiers
map deposited at NTA					
1001(1).1a (cont'd)	Area (Ha): Area (m2): Description: County: Address:	0.05638 563.8 Access Road Dublin Cark Park and rear access road off Sundrive Road, Dublin 12			The Occupier, Apartment 1, 11 Sundrive Road, Dublin 12  The Occupier, Apartment 1, 13 Sundrive Road, Dublin 12  The Occupier, Apartment 2, 11 Sundrive Road, Dublin 12

#### **Lands Being Permanently Acquired**

Number on	Quantity,	Description, and situation of land	Owners or Reputed Owners	<b>Lessees or Reputed Lessees</b>	Occupiers
map					
deposited at					
NTA					
1001(1).1a	Area (Ha):	0.05638			The Occupier,
(cont'd)	Area (m2):	563.8			Apartment 2,
	Description:	Access Road			13 Sundrive Road,
	County:	Dublin			Dublin 12
	Address:	Cark Park and rear access road off			
		Sundrive Road, Dublin 12			
					The Occupier,
					Flat 1,
					161 Kimmage Road Lower,
					Dublin 6w,
					D6WEE36
					The Occupier,
					Flat 1,
					165 Kimmage Road Lower,
					Dublin 6w,
					D6WCP80

#### **Lands Being Permanently Acquired**

Number on	Quantity,	Description, and situation of land	Owners or Reputed Owners	<b>Lessees or Reputed Lessees</b>	Occupiers
map deposited at NTA					
1001(1).1a	Area (Ha):	0.05638			The Occupier,
(cont'd)	Area (m2):	563.8			Flat 1,
	Description:	Access Road			7 Sundrive Road,
	County:	Dublin			Dublin 12
	Address:	Cark Park and rear access road off			
		Sundrive Road, Dublin 12			
					The Occupier,
					Flat 2,
					161 Kimmage Road Lower,
					Dublin 6w,
					D6WH932
					The Occupier,
					Flat 2,
					165 Kimmage Road Lower,
					Dublin 6w,
					D6WVW25

#### **Lands Being Permanently Acquired**

Number on	Quantity,	Description, and situation of land	Owners or Reputed Owners	Lessees or Reputed Lessees	Occupiers
map					
deposited at					
NTA	A (II )	0.05/20			TEL O :
1001(1).1a	Area (Ha):	0.05638			The Occupier,
(cont'd)	Area (m2):	563.8			Flat 2,
	Description:	Access Road			7 Sundrive Road,
	County:	Dublin			Dublin 12
	Address:	Cark Park and rear access road off			
		Sundrive Road, Dublin 12			
		,			
					The Occupier,
					Flat 3,
					161 Kimmage Road Lower,
					Dublin 6w,
					D6WV201
					D0W V201
					The Occupier,
					Flat 3,
					7 Sundrive Road,
					Dublin 12

#### **Lands Being Permanently Acquired**

Number on	Quantity,	Description, and situation of land	Owners or Reputed Owners	<b>Lessees or Reputed Lessees</b>	Occupiers
map					
deposited at					
NTA					
1001(1).1a	Area (Ha):	0.05638			The Occupier,
(cont'd)	Area (m2):	563.8			Flat 4,
	Description:	Access Road			161 Kimmage Road Lower,
	County:	Dublin			Dublin 6w,
	Address:	Cark Park and rear access road off			D6WY449
		Sundrive Road, Dublin 12			
					The Occupier,
					Flat 4,
					7 Sundrive Road,
					Dublin 12
					The Occupier,
					Ground Floor Retail Unit,
					163 Kimmage Road Lower,
					Kimmage,
					Dublin 6W

#### **Lands Being Permanently Acquired**

Number on	Quantity,	Description, and situation of land	Owners or Reputed Owners	Lessees or Reputed Lessees	Occupiers
map deposited at NTA					
1001(1).1a (cont'd)	Area (Ha): Area (m2): Description: County: Address:	0.05638 563.8 Access Road Dublin Cark Park and rear access road off Sundrive Road, Dublin 12			The Occupier, Ground Floor Retail Unit, 167 Kimmage Road Lower, Dublin 6w  Venus Hair Salon, 1 Sundrive Road,
1002(1).1g	Area (Ha):	0.02995	Mr. Damien Monaghan,	Dublin City Council,	Dublin 12, D12FEX6  Miss. Anne Marie O'Neill,
	Area (m2): Description: County: Address:	299.5 Riverbed Dublin Road at Mount Argus Square Apartments, Mount Argus Way, Dublin 6W	122 Stepaside Park, Stepaside, Dublin 18, D18 PY17	Civic Offices, Wood Quay, Dublin 8, D08 RF3F	3 Mount Argus Square, Mount Argus Way, Dublin 6W, D6W YV10

#### **Lands Being Permanently Acquired**

Number on	Quantity,	Description, and situation of land	Owners or Reputed Owners	Lessees or Reputed Lessees	Occupiers
map deposited at NTA					
1002(1).1g	Area (Ha):	0.02995	Mr. James Monaghan,	Mr. Damien Monaghan,	Miss. Colette Fahey,
(cont'd)	Area (m2):	299.5	Ballinteer Lodge,	122 Stepaside Park,	19 Mount Argus Square,
	Description:	Riverbed	Ballinteer Road,	Stepaside,	Mount Argus Way,
	County:	Dublin	Dublin 16,	Dublin 18,	Dublin 6W,
	Address:	Road at Mount Argus Square Apartments, Mount Argus Way, Dublin 6W	D16 V9R6	D18 PY17	D6W E446
			The Monte Argentario Trust	Mr. James Monaghan,	Miss. Grace Kerr,
			CLG,	Ballinteer Lodge,	10 Mount Argus Square,
			Provincial Office,	Ballinteer Road,	Mount Argus Way,
			St. Paul's Retreat,	Dublin 16,	Dublin 6W,
			Mount Argus, Dublin 6	D16 V9R6	D6W C935
				Stoneboat Property	Miss. Karen Sheil,
				Management Clg,	9 Mount Argus Square,
				Unit 2 Ballinteer Business	Mount Argus Way,
				Centre,	Dublin 6W,
				Ballinteer Avenue,	D6W F662
				Dublin 16	

#### **Lands Being Permanently Acquired**

Number on	Quantity,	Description, and situation of land	Owners or Reputed Owners	Lessees or Reputed Lessees	Occupiers
map deposited at NTA					
1002(1).1g (cont'd)	Area (Ha): Area (m2): Description: County: Address:	0.02995 299.5 Riverbed Dublin Road at Mount Argus Square Apartments, Mount Argus Way, Dublin 6W			Miss. Niamh O'Connor, 6 Mount Argus Square, Mount Argus Way, Dublin 6W, D6W YX53
					Mr. Aidan Morris, 12 Mount Argus Square, Mount Argus Way, Dublin 6W, D6W W953  Mr. Alan McDonagh, 17 Mount Argus Square, Mount Argus Way, Dublin 6W, D6W HX64

#### **Lands Being Permanently Acquired**

Number on	Quantity,	Description, and situation of land	Owners or Reputed Owners	Lessees or Reputed Lessees	Occupiers
map deposited at NTA					
1002(1).1g (cont'd)	Area (Ha): Area (m2): Description: County: Address:	0.02995 299.5 Riverbed Dublin Road at Mount Argus Square Apartments, Mount Argus Way, Dublin 6W			Mr. Damien Monaghan, 14 Mount Argus Square, Mount Argus Way, Dublin 6W, D6W VX23  Mr. Damien Monaghan, 16 Mount Argus Square, Mount Argus Way, Dublin 6w, D6WHY30  Mr. Eamonn Clinton, 5 Mount Argus Square, Mount Argus Way, Dublin 6W, D6W F894

#### **Lands Being Permanently Acquired**

Number on	Quantity,	Description, and situation of land	Owners or Reputed Owners	<b>Lessees or Reputed Lessees</b>	Occupiers
map deposited at NTA					
1002(1).1g (cont'd)	Area (Ha): Area (m2): Description: County: Address:	0.02995 299.5 Riverbed Dublin Road at Mount Argus Square Apartments, Mount Argus Way, Dublin 6W			Mr. Frank Crowley, Knockbrack, Monaseed, Co. Wexford, Y25R5V9  Mr. James Monaghan, 18 Mount Argus Square, Mount Argus Way, Dublin 6W, D6W XY83  Mr. John Moylan, 11 Mount Argus Square, Mount Argus Way, Dublin 6W, D6W YX26

#### **Lands Being Permanently Acquired**

Number on	Quantity, Description, and situation of land		Owners or Reputed Owners	<b>Lessees or Reputed Lessees</b>	Occupiers
map deposited at NTA					
1002(1).1g (cont'd)	Area (Ha): Area (m2):	0.02995 299.5			Mr. Niall O'Lideadha, 15 Mount Argus Square,
(cont a)	Description:	Riverbed			Mount Argus Way,
	County: Address:	Dublin Road at Mount Argus Square Apartments, Mount Argus Way, Dublin 6W			Dublin 6w, D6WX276
					Mr. Paul Cashman, 25 Airfield Road, Rathgar, Dublin 6, D06D2W3
					Mr. Paul Kerr, 10 Mount Argus Square, Mount Argus Way, Dublin 6W, D6W C935

#### **Lands Being Permanently Acquired**

Number on	Quantity, Description, and situation of land		Owners or Reputed Owners	Lessees or Reputed Lessees	Occupiers
map deposited at NTA					
1002(1).1g (cont'd)	Area (Ha): Area (m2): Description: County: Address:	0.02995 299.5 Riverbed Dublin Road at Mount Argus Square Apartments, Mount Argus Way, Dublin 6W			Mr. Paul O'Donnell, 11 Mount Argus Square, Mount Argus Way, Dublin 6W, D6W YX26  Mr. Stephen O'Donnell, 21 Mount Argus Square, Mount Argus Way, Dublin 6W, D6W P282  Mr. Sylvian Borel, 20 Mount Argus Square, Mount Argus Way, Dublin 6W, D6W HR24

## **Lands Being Permanently Acquired**

Number on	Quantity,	Description, and situation of land	Owners or Reputed Owners	<b>Lessees or Reputed Lessees</b>	Occupiers
map deposited at NTA					
1002(1).1g (cont'd)	Area (Ha): Area (m2): Description: County: Address:	0.02995 299.5 Riverbed Dublin Road at Mount Argus Square Apartments, Mount Argus Way, Dublin 6W			Mr. William O'Brien, 7 Mount Argus Square, Mount Argus Way, Dublin 6w, D6WT228  Mrs. Adrienne Monaghan, 18 Mount Argus Square, Mount Argus Way, Dublin 6W, D6W XY83  Mrs. Eleanor Monaghan, 14 Mount Argus Square, Mount Argus Way, Dublin 6W, Doblin 6W, Doblin 6W, D6W VX23

## **Lands Being Permanently Acquired**

Number on	Quantity, Description, and sit	uation of land	Owners or Reputed Owners	<b>Lessees or Reputed Lessees</b>	Occupiers
map deposited at NTA					
1002(1).1g (cont'd)	Area (Ha): Area (m2): Description: County: Address: Road at Mount Arg Apartments, Mount Dublin 6W	-			Mrs. Helen Borel, 20 Mount Argus Square, Mount Argus Way, Dublin 6w, D6WHR24  Ms. Azucena Yague Revilla, 12 Mount Argus Square, Mount Argus Way, Dublin 6w, D6WW953  Ms. Caitriona Dempsey, 1 Mount Argus Square, Mount Argus Way, Dublin 6W, D6W PK37

## **Lands Being Permanently Acquired**

Number on	Quantity,	Description, and situation of land	Owners or Reputed Owners	<b>Lessees or Reputed Lessees</b>	Occupiers
map deposited at NTA					
1002(1).1g (cont'd)	Area (Ha): Area (m2): Description: County: Address:	0.02995 299.5 Riverbed Dublin Road at Mount Argus Square Apartments, Mount Argus Way, Dublin 6W			Ms. Celina McLaughlin, 3 Mount Argus Square, Mount Argus Way, Dublin 6W, D6WYV10  Ms. Eleanor Monaghan, 16 Mount Argus Square, Mount Argus Way, Dublin 6w, D6WHY30  Ms. Patricia Cordelle, 13 Mount Argus Square, Mount Argus Way, Dublin 6W, D6W YP08

## **Lands Being Permanently Acquired**

Number on		Description, and situation of land	Owners or Reputed Owners	Lessees or Reputed Lessees	Occupiers
map		_	_	_	
deposited at NTA					
1002(1).1g	Area (Ha):	0.02995			Ms. Paula Brady,
(cont'd)	Area (m2):	299.5			4 Mount Argus Square,
	Description:	Riverbed			Mount Argus Way,
	County:	Dublin			Dublin 6W,
	Address:	Road at Mount Argus Square			D6W NN92
		Apartments, Mount Argus Way,			
		Dublin 6W			
					Office of Public Works,
					Head Office,
					Jonathan Swift Street,
					Trim,
					Co. Meath,
					C15 NX36
					Paramount Estates Limited,
					7A Saint Kieran's Enterprise
					Centre,
					Furze Road,
					Sandyford Business Park,
					Dublin 18,
					Dublin,
					D18F2Y3

## **Lands Being Permanently Acquired**

Number on	Quantity,	Description, and situation of land	Owners or Reputed Owners	<b>Lessees or Reputed Lessees</b>	Occupiers
map deposited at NTA					
1002(1).1g (cont'd)	Area (Ha): Area (m2): Description: County: Address:	0.02995 299.5 Riverbed Dublin Road at Mount Argus Square Apartments, Mount Argus Way, Dublin 6W			Siun Tobin, 2 Mount Argus Square, Mount Argus Way, Dublin 6W, D6W VY82  The Occupier, 14 Mount Argus Square, Mount Argus Way, Dublin 6w, D6WVX23  The Occupier, 16 Mount Argus Square, Mount Argus Way, Dublin 6w, Dublin 6w, D6WHY30

## **Lands Being Permanently Acquired**

Number on		Description, and situation of land	Owners or Reputed Owners	Lessees or Reputed Lessees	Occupiers
map deposited at NTA	•	•		-	·
1002(1).1g (cont'd)	Area (Ha): Area (m2): Description: County: Address:	0.02995 299.5 Riverbed Dublin Road at Mount Argus Square Apartments, Mount Argus Way, Dublin 6W			The Occupier, 4 Mount Argus Square, Mount Argus Way, Dublin 6W, D6W NN92  The Occupier,
					8 Mount Argus Square, Mount Argus Way, Dublin 6w, D6WE434
1003(1).1d	Area (Ha): Area (m2): Description: County: Address:	0.00133 13.3 House Garden Dublin 61 Harolds Cross Road, Dublin 6W, D6W R802	Dublin City Council, Civic Offices, Wood Quay, Dublin 8, D08 RF3F	None	Ms. Eileen Brosnan, 61 Harold's Cross Road, Dublin 6W

## **Lands Being Permanently Acquired**

Number on	Quantity,	Description, and situation of land	Owners or Reputed Owners	Lessees or Reputed Lessees	Occupiers
map deposited at NTA					
1004(1).1d	Area (Ha): Area (m2): Description: County: Address:	0.00100 10.0 House Garden Dublin 59 Harolds Cross Road, Dublin 6W, D6W KV61	Dublin City Council, Civic Offices, Wood Quay, Dublin 8, D08 RF3F	None	Mr. Peter Kelly, 59 Harolds Cross Road, Dublin 6W  Mrs. Breege Kelly, 59 Harold's Cross Road, Dublin 6W, D6W KV61
1005(1).1d	Area (Ha): Area (m2): Description: County: Address:	0.00099 9.9 House Garden Dublin 57 Harolds Cross Road, Dublin 6W, D6W TW88	Dublin City Council, Civic Offices, Wood Quay, Dublin 8, D08 RF3F	None	Ms. Sinead Fitzpatrick, 57 Harold's Cross Road, Dublin 6W

## **Lands Being Permanently Acquired**

Number on	Quantity,	Description, and situation of land	Owners or Reputed Owners	Lessees or Reputed Lessees	Occupiers
map deposited at NTA					
1006(1).1d	Area (Ha): Area (m2): Description: County: Address:	0.00136 13.6 House Garden Dublin 55 Harold's Cross Road, Dublin 6W, D6WYV57	Dublin City Council, Civic Offices, Wood Quay, Dublin 8, D08 RF3F	None	Ms. Roisin McGlinchey, 55 Harold's Cross Road, Dublin 6W
1007(1).1d	Area (Ha): Area (m2): Description: County: Address:	0.00288 28.8 House Garden Dublin 53 Harolds Cross Road, Dublin 6W, D6W XK51	Dublin City Council, Civic Offices, Wood Quay, Dublin 8, D08 RF3F  Mr. Richard Delaney, 20 Brickfield Drive, Crumlin, Dublin 12, D12RY22	None	Mr. Richard Delaney, 20 Brickfield Drive, Crumlin, Dublin 12, D12RY22  The Occupier, 53 Harold's Cross Road, Dublin 6W, D6WXK51

## **Lands Being Permanently Acquired**

Number on	Quantity,	Description, and situation of land	Owners or Reputed Owners	<b>Lessees or Reputed Lessees</b>	Occupiers
map					
deposited at					
NTA					
1008(1).1d	Area (Ha):	0.00231	Dublin City Council,	None	Mr. Bernard Hennessy,
	Area (m2):	23.1	Civic Offices,		51 Harold's Cross Road,
	Description:	House Garden	Wood Quay,		Dublin 6W
	County:	Dublin	Dublin 8,		
	Address:	51 Harolds Cross Road, Dublin 6W,	D08 RF3F		
		D6W T257			
			Mr. Bernard Hennessy,		Ms. Alice Ryan,
			51 Harold's Cross Road,		51 Harold's Cross Road,
			Dublin 6W		Dublin 6W,
					D6WT257
			Ms. Alice Ryan,		
			51 Harold's Cross Road,		
			Dublin 6W,		
			D6WT257		

## **Lands Being Permanently Acquired**

Number on	Quantity,	Description, and situation of land	Owners or Reputed Owners	Lessees or Reputed Lessees	Occupiers
map	- •	- · ·	_	_	_
deposited at					
NTA					
1009(1).1d	Area (Ha):	0.00231	Dublin City Council,	None	Ms. Dympna Bohan,
	Area (m2):	23.1	Civic Offices,		81 Broadford Lawn,
	Description:	House Garden	Wood Quay,		Ballinteer,
	County:	Dublin	Dublin 8,		Dublin 16,
	Address:	49 Harolds Cross Road, Dublin 6W,	D08 RF3F		D16Y220
		D6W V209			
			Ms. Dympna Bohan,		The Estate of Mary Bohan,
			81 Broadford Lawn,		49 Harold's Cross Road,
			Ballinteer,		Dublin 6W,
			Dublin 16,		D6W V209
			D16Y220		
			The Estate of Mary Bohan,		
			49 Harold's Cross Road,		
			Dublin 6W,		
			D6W V209		

## **Lands Being Permanently Acquired**

Number on	Quantity,	Description, and situation of land	Owners or Reputed Owners	Lessees or Reputed Lessees	Occupiers
map deposited at NTA					
1010(1).1d	Area (Ha): Area (m2): Description: County: Address:	0.00219 21.9 House Garden Dublin 47 Harolds Cross Road, Dublin 6W, D6W KA02	Dublin City Council, Civic Offices, Wood Quay, Dublin 8, D08 RF3F  Ms. Anna Walsh, 47 Harold's Cross Road, Dublin 6W	None	Ms. Anna Walsh, 47 Harold's Cross Road, Dublin 6W
1011(1).1d	Area (Ha): Area (m2): Description: County: Address:	0.00225 22.5 House Garden Dublin 45 Harolds Cross Road, Dublin 6W, D6W RR25	Dublin City Council, Civic Offices, Wood Quay, Dublin 8, D08 RF3F	None	Mr. Joseph Byrne, 45 Harold's Cross Road, Dublin 6W

## **Lands Being Permanently Acquired**

Number on	Quantity,	Description, and situation of land	Owners or Reputed Owners	Lessees or Reputed Lessees	Occupiers
map deposited at NTA					
1011(1).1d (cont'd)	Area (Ha): Area (m2): Description: County: Address:	0.00225 22.5 House Garden Dublin 45 Harolds Cross Road, Dublin 6W, D6W RR25	Mr. Joseph Byrne, 45 Harold's Cross Road, Dublin 6W		Ms. Alice Byrne, 45 Harold's Cross Road, Dublin 6W
			Ms. Alice Byrne, 45 Harold's Cross Road, Dublin 6W		
1012(1).1d	Area (Ha): Area (m2): Description: County: Address:	0.00231 23.1 House Garden Dublin 43 Harolds Cross Road, Dublin 6W, D6W TF38	Dublin City Council, Civic Offices, Wood Quay, Dublin 8, D08 RF3F	None	Mr. Paul Dundon, 43 Harold's Cross Road, Dublin 6W

## **Lands Being Permanently Acquired**

Number on	Quantity,	Description, and situation of land	Owners or Reputed Owners	<b>Lessees or Reputed Lessees</b>	Occupiers
map deposited at NTA					
1012(1).1d (cont'd)	Area (Ha): Area (m2): Description: County: Address:	0.00231 23.1 House Garden Dublin 43 Harolds Cross Road, Dublin 6W, D6W TF38	Mr. Paul Dundon, 43 Harold's Cross Road, Dublin 6W		
1013(1).1d	Area (Ha): Area (m2): Description: County: Address:	0.00101 10.1 House Garden Dublin 41 Harolds Cross Road, Dublin 6W, D6W NR53	Dublin City Council, Civic Offices, Wood Quay, Dublin 8, D08 RF3F	None	Ms. Thelma Byrne, 41 Harold's Cross Road, Dublin 6W, D6WNR53
1014(1).1d	Area (Ha): Area (m2): Description: County: Address:	0.00072 7.2 House Garden Dublin 39 Harolds Cross Road, Dublin 6W, D6W YY29	Dublin City Council, Civic Offices, Wood Quay, Dublin 8, D08 RF3F	None	Miss. Maeve Doyle, 39 Harold's Cross Road, Dublin 6W

## **Lands Being Permanently Acquired**

Number on map	Quantity,	Description, and situation of land	Owners or Reputed Owners	<b>Lessees or Reputed Lessees</b>	Occupiers
deposited at					
NTA					
1014(1).1d	Area (Ha):	0.00072			Mr. John Doyle,
(cont'd)	Area (m2):	7.2			39 Harold's Cross Road,
	Description:	House Garden			Dublin 6W
	County:	Dublin			
	Address:	39 Harolds Cross Road, Dublin 6W,			
		D6W YY29			
1015(1).1d	Area (Ha):	0.00078	Dublin City Council,	None	Miss. Lisa Harington,
	Area (m2):	7.8	Civic Offices,		37 Harold's Cross Road,
	Description:	House Garden	Wood Quay,		Dublin 6W
	County:	Dublin	Dublin 8,		
	Address:	37 Harolds Cross Road, Dublin 6W,	D08 RF3F		
		D6W E512			
					TEL O
					The Occupier,
					37 Harold's Cross Road,
					Dublin 6W,
					D6WE512

## **Lands Being Permanently Acquired**

Number on	Quantity,	Description, and situation of land	Owners or Reputed Owners	Lessees or Reputed Lessees	Occupiers
map deposited at NTA					
1016(1).1d	Area (Ha): Area (m2): Description: County: Address:	0.00125 12.5 House Garden Dublin 35 Harolds Cross Road, Dublin 6W, D6W K407	Dublin City Council, Civic Offices, Wood Quay, Dublin 8, D08 RF3F	None	Miss. Melissa Meehan, 35 Harold's Cross Road, Dublin 6W  The Occupier, 35 Harold's Cross Road, Dublin 6W, D6WK407
1017(1).1d	Area (Ha): Area (m2): Description: County: Address:	0.00179 17.9 House Garden Dublin 33 Harolds Cross Road, Dublin 6W, D6W F212	Dublin City Council, Civic Offices, Wood Quay, Dublin 8, D08 RF3F	None	Miss. Deirdre Pender, 33 Harold's Cross Road, Dublin 6W

## **Lands Being Permanently Acquired**

Number on map deposited at NTA	Quantity,	Description, and situation of land	Owners or Reputed Owners	Lessees or Reputed Lessees	Occupiers
1018(1).1d	Area (Ha): Area (m2): Description: County: Address:	0.00355 35.5 House Garden Dublin Footpath to front of Greenmount Close, Dublin 6W	Focus Housing Association CLG, 9-12 High Street, Dublin 8, D08 E1W0  Miss. Niamh Draper, 2 Howick Park Avenue, Penwortham, Preston, PR1 OLS, England  Mr. Jeff Draper, 2 Howick Park Avenue, Penwortham, Preston, PR1 OLS, England  Mr. Jeff Draper, 2 Howick Park Avenue, Penwortham, Preston, PR1 OLS, England	Life In Motion Limited, 1 Terenure Place, Terenure, Dublin 6W, D6WFN23	Anne O'Flaherty, 28 Greenmount Close, Dublin 6W, D6WKV12  Glen Zhang, 21 Greenmount Close, Churchtown, Dublin 6W, D6WKF21  Li Zhang, 21 Greenmount Close, Harold's Cross Road, Dublin 6W, D6WKF21

## **Lands Being Permanently Acquired**

Number on	Quantity,	Description, and situation of land	Owners or Reputed Owners	<b>Lessees or Reputed Lessees</b>	Occupiers
map					
deposited at					
NTA					
1018(1).1d	Area (Ha):	0.00355			Ms. Anna B. O'Connor,
(cont'd)	Area (m2):	35.5			18 Greenmount Close,
	Description:	House Garden			Dublin 6w,
	County:	Dublin			D6WTW29
	Address:	Footpath to front of Greenmount			
		Close, Dublin 6W			
					Ms. Carla Cametto,
					17 Greenmount Close,
					Dublin 6w,
					D6WDT21
					The Occupier,
					1 Greenmount Close,
					Dublin 6w,
					D6WK640
					D0 W <b>K</b> 04U

## **Lands Being Permanently Acquired**

Number on	Quantity,	Description, and situation of land	Owners or Reputed Owners	<b>Lessees or Reputed Lessees</b>	Occupiers
map deposited at NTA					
(cont'd)	Area (Ha): Area (m2): Description: County: Address:	0.00355 35.5 House Garden Dublin Footpath to front of Greenmount Close, Dublin 6W			The Occupier, 10 Greenmount Close, Dublin 6w, D6WN886  The Occupier, 11 Greenmount Close, Dublin 6w, D6WXK60  The Occupier, 12 Greenmount Close, Dublin 6w, D6WTV00

## **Lands Being Permanently Acquired**

Number on	Quantity,	Description, and situation of land	Owners or Reputed Owners	Lessees or Reputed Lessees	Occupiers
map					
deposited at					
NTA					
1018(1).1d	Area (Ha):	0.00355			The Occupier,
(cont'd)	Area (m2):	35.5			13 Greenmount Close,
	Description:	House Garden			Dublin 6w,
	County:	Dublin			D6WC932
	Address:	Footpath to front of Greenmount			
		Close, Dublin 6W			
					The Occupier,
					14 Greenmount Close,
					Dublin 6w,
					D6WAP59
					The Occupier,
					15 Greenmount Close,
					Dublin 6w,
					D6WA338

## **Lands Being Permanently Acquired**

Number on	Quantity,	Description, and situation of land	Owners or Reputed Owners	<b>Lessees or Reputed Lessees</b>	Occupiers
map					
deposited at					
NTA					
1018(1).1d	Area (Ha):	0.00355			The Occupier,
(cont'd)	Area (m2):	35.5			16 Greenmount Close,
	Description:	House Garden			Dublin 6w,
	County:	Dublin			D6WPT91
	Address:	Footpath to front of Greenmount			
		Close, Dublin 6W			
					The Occupier,
					19 Greenmount Close,
					Dublin 6w,
					D6WNR74
					The Occupier,
					2 Greenmount Close,
					Dublin 6w,
					D6WPP26
					D0 W11 20

## **Lands Being Permanently Acquired**

Number on	Quantity,	Description, and situation of land	Owners or Reputed Owners	Lessees or Reputed Lessees	Occupiers
map					
deposited at					
NTA	A (II )	0.00255			TTI O :
1018(1).1d	Area (Ha):	0.00355			The Occupier,
(cont'd)	Area (m2):	35.5			20 Greenmount Close,
	Description:	House Garden			Dublin 6w,
	County:	Dublin			D6WPK54
	Address:	Footpath to front of Greenmount			
		Close, Dublin 6W			
					The Occupier,
					22 Greenmount Close,
					Dublin 6w,
					D6WP440
					201110
					The Occupier,
					23 Greenmount Close,
					Dublin 6w,
					· · · · · · · · · · · · · · · · · · ·
					D6WX097

## **Lands Being Permanently Acquired**

Number on	Quantity,	Description, and situation of land	Owners or Reputed Owners	Lessees or Reputed Lessees	Occupiers
map					
deposited at					
NTA					
1018(1).1d	Area (Ha):	0.00355			The Occupier,
(cont'd)	Area (m2):	35.5			24 Greenmount Close,
	Description:	House Garden			Dublin 6w,
	County:	Dublin			D6WXK84
	Address:	Footpath to front of Greenmount			
		Close, Dublin 6W			
					The Occupier,
					25 Greenmount Close,
					Dublin 6w,
					D6WHW58
					The Occupier,
					26 Greenmount Close,
					Dublin 6w,
					D6WKH66

## **Lands Being Permanently Acquired**

Number on	Quantity,	Description, and situation of land	Owners or Reputed Owners	Lessees or Reputed Lessees	Occupiers
map					
deposited at					
NTA					
1018(1).1d	Area (Ha):	0.00355			The Occupier,
(cont'd)	Area (m2):	35.5			27 Greenmount Close,
	Description:	House Garden			Dublin 6w,
	County:	Dublin			D6WTD68
	Address:	Footpath to front of Greenmount			
		Close, Dublin 6W			
					The Occupier,
					3 Greenmount Close,
					Dublin 6w,
					D6WN261
					The Occupier,
					4 Greenmount Close,
					Dublin 6w,
					D6WT990

## **Lands Being Permanently Acquired**

Number on	Quantity,	Description, and situation of land	Owners or Reputed Owners	Lessees or Reputed Lessees	Occupiers
map					
deposited at					
NTA					
1018(1).1d	Area (Ha):	0.00355			The Occupier,
(cont'd)	Area (m2):	35.5			5 Greenmount Close,
	Description:	House Garden			Dublin 6w,
	County:	Dublin			D6WRY67
	Address:	Footpath to front of Greenmount			
		Close, Dublin 6W			
					The Occupier,
					6 Greenmount Close,
					Dublin 6w,
					D6WY019
					The Occupier,
					7 Greenmount Close,
					Dublin 6w,
					D6WFX96
					20111110

## **Lands Being Permanently Acquired**

Number on	Quantity,	Description, and situation of land	Owners or Reputed Owners	Lessees or Reputed Lessees	Occupiers
map deposited at NTA					
1018(1).1d (cont'd)	Area (Ha): Area (m2): Description: County: Address:	0.00355 35.5 House Garden Dublin Footpath to front of Greenmount Close, Dublin 6W			The Occupier, 8 Greenmount Close, Dublin 6w, D6WX510
					The Occupier, 9 Greenmount Close, Dublin 6w, D6WYR84
1019(1).1a	Area (Ha): Area (m2): Description: County: Address:	0.05938 593.8 Access Road Dublin Entrance to Our Ladys Hospice, Harolds Cross Road, Dublin 6W, D6W RY72	Our Ladys Hospice & Care Services (Our Ladys Hospice Ltd.), Our Lady's Hospice, Harold's Cross Road, Dublin 6W, D6W RY72	Age Action Ireland Ltd., 30/31 Camden Street Lower, Dublin 2, D02EC96	Anne O'Flaherty, 28 Greenmount Close, Dublin 6W, D6WKV12

## **Lands Being Permanently Acquired**

Number on	Quantity,	Description, and situation of land	Owners or Reputed Owners	<b>Lessees or Reputed Lessees</b>	Occupiers
map					
deposited at					
NTA					
1019(1).1a	Area (Ha):	0.05938	Theresa Kennedy,		The Trustees of the
(cont'd)	Area (m2):	593.8	Sisters of Charity Caritas,		Congregation of the Religious
	Description:	Access Road	Saint Mary's,		Sisters of Charity,
	County:	Dublin	15 Gilford Road,		Saint Mary's,
	Address:	Entrance to Our Ladys Hospice,	<del>Dublin 4,</del>		15 Gilford Road,
		Harolds Cross Road, Dublin 6W,	<del>D04 X337</del>		Sandymount
		D6W RY72			Dublin 4,
					D04 X337
			Una Mary O'Neill,		
			Sisters Of Charity Caritas,		
			Saint Mary's,		
			15 Gilford Road,		
			<del>Dublin 4,</del>		
			<del>D04-X337</del>		

## **Lands Being Permanently Acquired**

Number on	Quantity,	Description, and situation of land	Owners or Reputed Owners	Lessees or Reputed Lessees	Occupiers
map deposited at NTA					
1019(1).1a (cont'd)	Area (Ha): Area (m2): Description: County: Address:	0.05938 593.8 Access Road Dublin Entrance to Our Ladys Hospice, Harolds Cross Road, Dublin 6W, D6W RY72			Electricity Supply Board, ESB Head Office, 27 Fitzwilliam Street Lower, Dublin 2, D02KT92
					Ervia, Colvill House, 24-26 Talbot Street, Dublin 1, D01NP86  Focus Housing Association CLG, 9-12 High Street, Dublin 8, D08 E1W0

## **Lands Being Permanently Acquired**

Number on map deposited at	Quantity,	Description, and situation of land	Owners or Reputed Owners	Lessees or Reputed Lessees	Occupiers
NTA					
1019(1).1a	Area (Ha):	0.05938			Glen Zhang,
(cont'd)	Area (m2):	593.8			21 Greenmount Close,
	Description:	Access Road			Churchtown,
	County:	Dublin			Dublin 6W,
	Address:	Entrance to Our Ladys Hospice,			D6WKF21
		Harolds Cross Road, Dublin 6W,			
		D6W RY72			
					Li Zhang,
					21 Greenmount Close,
					Harold's Cross Road,
					Dublin 6W,
					D6WKF21
					Ms. Anna B. O'Connor,
					18 Greenmount Close,
					Dublin 6w,
					D6WTW29

## **Lands Being Permanently Acquired**

Number on	Quantity,	Description, and situation of land	Owners or Reputed Owners	<b>Lessees or Reputed Lessees</b>	Occupiers
map					
deposited at					
NTA					
1019(1).1a	Area (Ha):	0.05938			Ms. Carla Cametto,
(cont'd)	Area (m2):	593.8			17 Greenmount Close,
	Description:	Access Road			Dublin 6w,
	County:	Dublin			D6WDT21
	Address:	Entrance to Our Ladys Hospice,			
		Harolds Cross Road, Dublin 6W,			
		D6W RY72			
					Person or Persons Unknown
					The Occupier,
					1 Greenmount Close,
					Dublin 6w,
					D6WK640

## **Lands Being Permanently Acquired**

Number on	Quantity,	Description, and situation of land	Owners or Reputed Owners	Lessees or Reputed Lessees	Occupiers
map					
deposited at					
NTA	Amag (Ha):	0.05028			The Occupies
1019(1).1a	Area (Ha):	0.05938			The Occupier,
(cont'd)	Area (m2):	593.8			10 Greenmount Close,
	Description:	Access Road			Dublin 6w,
	County:	Dublin			D6WN886
	Address:	Entrance to Our Ladys Hospice,			
		Harolds Cross Road, Dublin 6W,			
		D6W RY72			
		BOW RT72			
					The Occupier,
					11 Greenmount Close,
					Dublin 6w,
					D6WXK60
					DOWAROO
					The Occupier,
					12 Greenmount Close,
					Dublin 6w,
					D6WTV00

## **Lands Being Permanently Acquired**

Number on	Quantity,	Description, and situation of land	Owners or Reputed Owners	<b>Lessees or Reputed Lessees</b>	Occupiers
map deposited at					
NTA					
1019(1).1a	Area (Ha):	0.05938			The Occupier,
(cont'd)	Area (m2):	593.8			13 Greenmount Close,
	Description:	Access Road			Dublin 6w,
	County:	Dublin			D6WC932
	Address:	Entrance to Our Ladys Hospice,			
		Harolds Cross Road, Dublin 6W,			
		D6W RY72			
					The Occupier,
					14 Greenmount Close,
					Dublin 6w,
					D6WAP59
					The Occupier,
					15 Greenmount Close,
					Dublin 6w,
					D6WA338

## **Lands Being Permanently Acquired**

Number on	Quantity,	Description, and situation of land	Owners or Reputed Owners	Lessees or Reputed Lessees	Occupiers
map					
deposited at					
NTA	A (III.)	0.05020			The Orangian
1019(1).1a	Area (Ha):	0.05938			The Occupier,
(cont'd)	Area (m2):	593.8			16 Greenmount Close,
	Description:	Access Road			Dublin 6w,
	County:	Dublin			D6WPT91
	Address:	Entrance to Our Ladys Hospice,			
		Harolds Cross Road, Dublin 6W,			
		D6W RY72			
		BOW RT72			
					The Occupier,
					19 Greenmount Close,
					Dublin 6w,
					D6WNR74
					DUWINK/4
					The Occupier,
					2 Greenmount Close,
					Dublin 6w,
					· ·
					D6WPP26

## **Lands Being Permanently Acquired**

Number on	Quantity,	Description, and situation of land	Owners or Reputed Owners	Lessees or Reputed Lessees	Occupiers
map deposited at NTA					
1019(1).1a (cont'd)	Area (Ha): Area (m2): Description: County: Address:	0.05938 593.8 Access Road Dublin Entrance to Our Ladys Hospice, Harolds Cross Road, Dublin 6W, D6W RY72			The Occupier, 20 Greenmount Close, Dublin 6w, D6WPK54
					The Occupier, 22 Greenmount Close, Dublin 6w, D6WP440  The Occupier, 23 Greenmount Close, Dublin 6w, D6WX097

## **Lands Being Permanently Acquired**

Number on	Quantity,	Description, and situation of land	Owners or Reputed Owners	<b>Lessees or Reputed Lessees</b>	Occupiers
map					
deposited at					
NTA					
1019(1).1a	Area (Ha):	0.05938			The Occupier,
(cont'd)	Area (m2):	593.8			24 Greenmount Close,
	Description:	Access Road			Dublin 6w,
	County:	Dublin			D6WXK84
	Address:	Entrance to Our Ladys Hospice,			
		Harolds Cross Road, Dublin 6W,			
		D6W RY72			
					The Occupier,
					25 Greenmount Close,
					Dublin 6w,
					D6WHW58
					The Occupier,
					26 Greenmount Close,
					Dublin 6w,
					D6WKH66

## **Lands Being Permanently Acquired**

Number on	Quantity,	Description, and situation of land	Owners or Reputed Owners	Lessees or Reputed Lessees	Occupiers
map					
deposited at					
NTA 1019(1).1a	Area (Ha):	0.05938			The Occupier,
	` '	593.8			-
(cont'd)	Area (m2):				27 Greenmount Close,
	Description:	Access Road			Dublin 6w,
	County:	Dublin			D6WTD68
	Address:	Entrance to Our Ladys Hospice,			
		Harolds Cross Road, Dublin 6W,			
		D6W RY72			
					The Occupier,
					3 Greenmount Close,
					Dublin 6w,
					D6WN261
					The Oceanies
					The Occupier,
					4 Greenmount Close,
					Dublin 6w,
					D6WT990

## **Lands Being Permanently Acquired**

Number on	Quantity,	Description, and situation of land	Owners or Reputed Owners	<b>Lessees or Reputed Lessees</b>	Occupiers
map					
deposited at					
NTA					
1019(1).1a	Area (Ha):	0.05938			The Occupier,
(cont'd)	Area (m2):	593.8			5 Greenmount Close,
	Description:	Access Road			Dublin 6w,
	County:	Dublin			D6WRY67
	Address:	Entrance to Our Ladys Hospice,			
		Harolds Cross Road, Dublin 6W,			
		D6W RY72			
					The Occupier,
					6 Greenmount Close,
					Dublin 6w,
					D6WY019
					2011 1019
					The Occupier,
					7 Greenmount Close,
					Dublin 6w,
					D6WFX96

### **Lands Being Permanently Acquired**

Number on	Quantity,	Description, and situation of land	Owners or Reputed Owners	Lessees or Reputed Lessees	Occupiers
map deposited at NTA					
1019(1).1a (cont'd)	Area (Ha): Area (m2): Description: County: Address:	0.05938 593.8 Access Road Dublin Entrance to Our Ladys Hospice, Harolds Cross Road, Dublin 6W, D6W RY72			The Occupier, 8 Greenmount Close, Dublin 6w, D6WX510  The Occupier, 9 Greenmount Close, Dublin 6w,
1019(2).1f	Area (Ha): Area (m2): Description: County: Address:	0.06823 682.3 Recreational Dublin Entrance to Our Ladys Hospice, Harolds Cross Road, Dublin 6W, D6W RY72	Our Ladys Hospice & Care Services (Our Ladys Hospice Ltd.), Our Lady's Hospice, Harold's Cross Road, Dublin 6W, D6W RY72	Age Action Ireland Ltd., 30/31 Camden Street Lower, Dublin 2, D02EC96	D6WYR84  Anne O'Flaherty, 28 Greenmount Close, Dublin 6W, D6WKV12

### **Lands Being Permanently Acquired**

Number on	Quantity,	Description, and situation of land	Owners or Reputed Owners	<b>Lessees or Reputed Lessees</b>	Occupiers
map deposited at NTA					
1019(2).1f (cont'd)	Area (Ha): Area (m2): Description: County: Address:	0.06823 682.3 Recreational Dublin Entrance to Our Ladys Hospice, Harolds Cross Road, Dublin 6W, D6W RY72	Theresa Kennedy, Sisters of Charity Caritas, Saint Mary's, 15 Gilford Road, Dublin 4, D04 X337		Electricity Supply Board, ESB Head Office, 27 Fitzwilliam Street Lower, Dublin 2, D02KT92
			Una Mary O'Neill, Sisters Of Charity Caritas, Saint Mary's, 15 Gilford Road, Dublin 4, D04 X337		Ervia, Colvill House, 24-26 Talbot Street, Dublin 1, D01NP86
					Focus Housing Association CLG, 9-12 High Street, Dublin 8, D08 E1W0

### **Lands Being Permanently Acquired**

Number on	Quantity,	Description, and situation of land	Owners or Reputed Owners	Lessees or Reputed Lessees	Occupiers
map deposited at NTA					
1019(2).1f	Area (Ha):	0.06823			Glen Zhang,
(cont'd)	Area (m2): Description: County: Address:	682.3 Recreational Dublin Entrance to Our Ladys Hospice, Harolds Cross Road, Dublin 6W, D6W RY72			21 Greenmount Close, Churchtown, Dublin 6W, D6WKF21
					Li Zhang, 21 Greenmount Close, Harold's Cross Road, Dublin 6W, D6WKF21
					Ms. Anna B. O'Connor, 18 Greenmount Close, Dublin 6w, D6WTW29

### **Lands Being Permanently Acquired**

Number on	Quantity,	Description, and situation of land	Owners or Reputed Owners	<b>Lessees or Reputed Lessees</b>	Occupiers
map					
deposited at					
NTA					
1019(2).1f	Area (Ha):	0.06823			Ms. Carla Cametto,
(cont'd)	Area (m2):	682.3			17 Greenmount Close,
	Description:	Recreational			Dublin 6w,
	County:	Dublin			D6WDT21
	Address:	Entrance to Our Ladys Hospice,			
		Harolds Cross Road, Dublin 6W,			
		D6W RY72			
					Person or Persons Unknown
					The Occupier,
					1 Greenmount Close,
					Dublin 6w,
					D6WK640

### **Lands Being Permanently Acquired**

rea (Ha):	0.06823			The Occupier,
area (m2):				10 Greenmount Close,
Description:	Recreational			Dublin 6w,
County:	Dublin			D6WN886
Address:	Entrance to Our Ladys Hospice,			
	Harolds Cross Road, Dublin 6W,			
	D6W RY72			
				The Occupier,
				11 Greenmount Close,
				Dublin 6w,
				D6WXK60
				The Occupier,
				12 Greenmount Close,
				Dublin 6w,
				D6WTV00
)e	escription: ounty:	escription: Recreational Dublin Entrance to Our Ladys Hospice, Harolds Cross Road, Dublin 6W,	escription: Recreational bunty: Dublin Entrance to Our Ladys Hospice, Harolds Cross Road, Dublin 6W,	escription: Recreational Dublin Entrance to Our Ladys Hospice, Harolds Cross Road, Dublin 6W,

### **Lands Being Permanently Acquired**

Number on	Quantity,	Description, and situation of land	Owners or Reputed Owners	<b>Lessees or Reputed Lessees</b>	Occupiers
map					
deposited at					
NTA					
1019(2).1f	Area (Ha):	0.06823			The Occupier,
(cont'd)	Area (m2):	682.3			13 Greenmount Close,
	Description:	Recreational			Dublin 6w,
	County:	Dublin			D6WC932
	Address:	Entrance to Our Ladys Hospice,			
		Harolds Cross Road, Dublin 6W,			
		D6W RY72			
					The Occupier,
					14 Greenmount Close,
					Dublin 6w,
					D6WAP59
					D0WAP39
					The Occupier,
					15 Greenmount Close,
					Dublin 6w,
					D6WA338

### **Lands Being Permanently Acquired**

Number on	Quantity,	Description, and situation of land	Owners or Reputed Owners	<b>Lessees or Reputed Lessees</b>	Occupiers
map					
deposited at					
NTA					
1019(2).1f	Area (Ha):	0.06823			The Occupier,
(cont'd)	Area (m2):	682.3			16 Greenmount Close,
	Description:	Recreational			Dublin 6w,
	County:	Dublin			D6WPT91
	Address:	Entrance to Our Ladys Hospice,			
		Harolds Cross Road, Dublin 6W,			
		D6W RY72			
					The Occupier,
					19 Greenmount Close,
					Dublin 6w,
					D6WNR74
					The Occupier,
					2 Greenmount Close,
					Dublin 6w,
					D6WPP26

### **Lands Being Permanently Acquired**

Quantity,	Description, and situation of land	Owners or Reputed Owners	<b>Lessees or Reputed Lessees</b>	Occupiers
Area (Ha):	0.06823			The Occupier,
Area (m2):	682.3			20 Greenmount Close,
Description:	Recreational			Dublin 6w,
County:	Dublin			D6WPK54
Address:	Entrance to Our Ladys Hospice,			
	Harolds Cross Road, Dublin 6W,			
	D6W RY72			
				The Occupier,
				22 Greenmount Close,
				Dublin 6w,
				D6WP440
				The Occupier,
				23 Greenmount Close,
				Dublin 6w,
				D6WX097
	Area (Ha): Area (m2): Description: County:	Area (m2): Description: County: Dublin Entrance to Our Ladys Hospice, Harolds Cross Road, Dublin 6W,	Area (Ha):  Area (m2):  Description:  County:  Address:  Entrance to Our Ladys Hospice, Harolds Cross Road, Dublin 6W,	Area (Ha):  Area (m2):  Description:  County:  Address:  Entrance to Our Ladys Hospice, Harolds Cross Road, Dublin 6W,

### **Lands Being Permanently Acquired**

Number on	Quantity,	Description, and situation of land	Owners or Reputed Owners	Lessees or Reputed Lessees	Occupiers
map					
deposited at					
NTA					
1019(2).1f	Area (Ha):	0.06823			The Occupier,
(cont'd)	Area (m2):	682.3			24 Greenmount Close,
	Description:	Recreational			Dublin 6w,
	County:	Dublin			D6WXK84
	Address:	Entrance to Our Ladys Hospice,			
		Harolds Cross Road, Dublin 6W,			
		D6W RY72			
					The Occupier,
					25 Greenmount Close,
					Dublin 6w,
					D6WHW58
					The Occupier
					The Occupier,
					26 Greenmount Close,
					Dublin 6w,
					D6WKH66

### **Lands Being Permanently Acquired**

Number on	Quantity,	Description, and situation of land	Owners or Reputed Owners	<b>Lessees or Reputed Lessees</b>	Occupiers
map					
deposited at					
NTA					
1019(2).1f	Area (Ha):	0.06823			The Occupier,
(cont'd)	Area (m2):	682.3			27 Greenmount Close,
	Description:	Recreational			Dublin 6w,
	County:	Dublin			D6WTD68
	Address:	Entrance to Our Ladys Hospice,			
		Harolds Cross Road, Dublin 6W,			
		D6W RY72			
					The Occupier,
					3 Greenmount Close,
					Dublin 6w,
					D6WN261
					The Occupier,
					4 Greenmount Close,
					Dublin 6w,
					D6WT990

### **Lands Being Permanently Acquired**

Number on	Quantity,	Description, and situation of land	Owners or Reputed Owners	<b>Lessees or Reputed Lessees</b>	Occupiers
map					
eposited at					
NTA					
019(2).1f	Area (Ha):	0.06823			The Occupier,
cont'd)	Area (m2):	682.3			5 Greenmount Close,
	Description:	Recreational			Dublin 6w,
	County:	Dublin			D6WRY67
	Address:	Entrance to Our Ladys Hospice,			
		Harolds Cross Road, Dublin 6W,			
		D6W RY72			
					The Occupier,
					6 Greenmount Close,
					Dublin 6w,
					D6WY019
					The Occupier,
					7 Greenmount Close,
					·
					,
					Dublin 6w, D6WFX96

### **Lands Being Permanently Acquired**

Number on	Quantity,	Description, and situation of land	Owners or Reputed Owners	Lessees or Reputed Lessees	Occupiers
map deposited at NTA					
1019(2).1f (cont'd)	Area (Ha): Area (m2): Description: County: Address:	0.06823 682.3 Recreational Dublin Entrance to Our Ladys Hospice, Harolds Cross Road, Dublin 6W, D6W RY72			The Occupier, 8 Greenmount Close, Dublin 6w, D6WX510  The Occupier, 9 Greenmount Close, Dublin 6w, D6WYR84
1020(1).1a	Area (Ha): Area (m2): Description: County: Address:	0.00117 11.7 Access Road Dublin St. Clare's Convent, Harold's Cross Road, Harold's Cross, Dublin 6	Anne Kelly, The Sisters of St. Clare, St. Clare's Convent, Harolds Cross, Dublin 6	None	Owner(s)

### **Lands Being Permanently Acquired**

Number on	Quantity,	Description, and situation of land	Owners or Reputed Owners	<b>Lessees or Reputed Lessees</b>	Occupiers
map					
deposited at					
NTA					
1020(1).1a	Area (Ha):	0.00117	Kathleen Moore,		Marie Feely (Trustee),
(cont'd)	Area (m2):	11.7	The Sisters of St. Clare,		The Sisters of St. Clare,
	Description:	Access Road	St. Clare's Convent,		St. Clare's Convent,
	County:	Dublin	Harolds Cross,		Harolds Cross,
	Address:	St. Clare's Convent, Harold's Cross	Dublin 6		Dublin 6
		Road, Harold's Cross, Dublin 6			
			Margaret McElgunn,		Patricia Rogers (Trustee),
			The Sisters of St. Clare,		The Sisters of St. Clare,
			St. Clare's Convent,		St. Clare's Convent,
			Harolds Cross,		Harolds Cross,
			Dublin 6		Dublin 6
			Mark Hollywood,		Roslyn McCabe (Trustee),
			The Sisters of St. Clare,		The Sisters of St. Clare,
			St. Clare's Convent,		St. Clare's Convent,
			Harolds Cross,		Harolds Cross,
			Dublin 6		Dublin 6

### **Lands Being Permanently Acquired**

Number on	Quantity,	Description, and situation of land	Owners or Reputed Owners	<b>Lessees or Reputed Lessees</b>	Occupiers
map					
deposited at					
NTA					
1020(1).1a	Area (Ha):	0.00117	Maureen O'Dea,		St. Clare's Convent,
(cont'd)	Area (m2):	11.7	The Sisters of St. Clare,		Harold's Cross Road,
	Description:	Access Road	St. Clare's Convent,		Dublin 6W,
	County:	Dublin	Harolds Cross,		D6W HX79
	Address:	St. Clare's Convent, Harold's Cross	Dublin 6		
		Road, Harold's Cross, Dublin 6			
					St. Clare's Pre-school,
					Harold's Cross Road,
					Dublin 6w,
					D6W YR04
					The Board of Management,
					St. Clare's Primary School,
					Harold's Cross Road,
					Dublin 6W,
					D6W WC86

# **Lands Being Permanently Acquired**

Number on	Quantity,	Description, and situation of land	Owners or Reputed Owners	Lessees or Reputed Lessees	Occupiers
map deposited at NTA					
1020(1).1a	Area (Ha):	0.00117			Trustees of St. Clare's
(cont'd)	Area (m2):	11.7			Convent National School,
	Description:	Access Road			Harolds Cross,
	County:	Dublin			Dublin 6,
	Address:	St. Clare's Convent, Harold's Cross			D6WWC86
		Road, Harold's Cross, Dublin 6			
1021(1).1c	Area (Ha):	0.00973	Mr. Barra Gordan,	None	Owner(s)
	Area (m2):	97.3	32A Clanbrassil Street Upper,		
	Description:	Commercial	Dublin 8		
	County:	Dublin			
	Address:	Gordon's Fuel Depot & 32A			
		Clanbrassil Street Upper, Dublin 8			
			The Estate of Major Hume		Eircom Limited,
			Grogan,		Eir Network Management
			c/o Alice Krabbe,		Centre,
			Executrix,		2022 Bianconi Avenue,
			5 Portway Road,		Citywest Business Campus,
			Stone,		Dublin 24,
			Aylesbury Buckinghamshire,		D24HX03
			England HP178RP		

### **Lands Being Permanently Acquired**

Number on	Quantity,	Description, and situation of land	Owners or Reputed Owners	<b>Lessees or Reputed Lessees</b>	Occupiers
map					
deposited at					
NTA					
1021(1).1c	Area (Ha):	0.00973	The Estate of Major Hume		Electricity Supply Board,
(cont'd)	Area (m2):	97.3	Grogan,		ESB Head Office,
	Description:	Commercial	c/o O'Doherty,		27 Fitzwilliam Street Lower,
	County:	Dublin	Warren & Associates,		Dublin 2,
	Address:	Gordon's Fuel Depot & 32A	Melrose,		D02KT92
		Clanbrassil Street Upper, Dublin 8	2 Charlotte Row,		
			Gorey,		
			Wexford Y25K6R2		
			Waterways Ireland,		Gordon's Fuels,
			2 Sligo Road,		Clanbrassil Street Upper,
			Enniskillen,		Dublin 8,
			Co. Fermanagh,		D08R6TR
			BT747JY		
					Mr. Barra Gordan, 32A Clanbrassil Street Upper, Dublin 8

### **Lands Being Permanently Acquired**

Number on map deposited at NTA	Quantity,	Description, and situation of land	Owners or Reputed Owners	Lessees or Reputed Lessees	Occupiers
1021(2).1d	Area (Ha): Area (m2): Description: County: Address:	0.01172 117.2 House Garden Dublin Gordon's Fuel Depot & 32A Clanbrassil Street Upper, Dublin 8	Mr. Barra Gordan, 32A Clanbrassil Street Upper, Dublin 8	None	Owner(s)
			The Estate of Major Hume Grogan, c/o Alice Krabbe, Executrix, 5 Portway Road, Stone, Aylesbury Buckinghamshire, England HP178RP		Eircom Limited, Eir Network Management Centre, 2022 Bianconi Avenue, Citywest Business Campus, Dublin 24, D24HX03
			The Estate of Major Hume Grogan, c/o O'Doherty, Warren & Associates, Melrose, 2 Charlotte Row, Gorey, Wexford Y25K6R2		Electricity Supply Board, ESB Head Office, 27 Fitzwilliam Street Lower, Dublin 2, D02KT92

### **Lands Being Permanently Acquired**

Number on		Description, and situation of land	Owners or Reputed Owners	Lessees or Reputed Lessees	Occupiers
map deposited at NTA		• /	•	•	
1021(2).1d	Area (Ha):	0.01172	Waterways Ireland,		Gordon's Fuels,
(cont'd)	Area (m2):	117.2	2 Sligo Road,		Clanbrassil Street Upper,
	Description:	House Garden	Enniskillen,		Dublin 8,
	County:	Dublin	Co. Fermanagh,		D08R6TR
	Address:	Gordon's Fuel Depot & 32A	BT747JY		
		Clanbrassil Street Upper, Dublin 8			
					Mr. Barra Gordan, 32A Clanbrassil Street Upper, Dublin 8
1021(3).1z	Area (Ha):	0.00162	Mr. Barra Gordan,	None	Owner(s)
	Area (m2):	16.2	32A Clanbrassil Street Upper,		
	Description:	Airspace	Dublin 8		
	County:	Dublin			
	Address:	Gordon's Fuel Depot & 32A			
		Clanbrassil Street Upper, Dublin 8			
		Freehold acquisition of airspace from			
		a level of 23.95m above Ordnance			
		Datum Malin Head. Shown as			
		hatched area on deposit map.			

### **Lands Being Permanently Acquired**

Number on	Quantity,	Description, and situation of land	Owners or Reputed Owners	Lessees or Reputed Lessees	Occupiers
map		•	-	•	•
deposited at					
NTA					
1021(3).1z	Area (Ha):	0.00162	The Estate of Major Hume		Eircom Limited,
(cont'd)	Area (m2):	16.2	Grogan,		Eir Network Management
	Description:	Airspace	c/o Alice Krabbe,		Centre,
	County:	Dublin	Executrix,		2022 Bianconi Avenue,
	Address:	Gordon's Fuel Depot & 32A	5 Portway Road,		Citywest Business Campus,
		Clanbrassil Street Upper, Dublin 8	Stone,		Dublin 24,
		Freehold acquisition of airspace from	Aylesbury Buckinghamshire,		D24HX03
		a level of 23.95m above Ordnance	England HP178RP		
		Datum Malin Head. Shown as			
		hatched area on deposit map.			
			The Forder CM in H		Electricity Count Descrit
			The Estate of Major Hume		Electricity Supply Board,
			Grogan,		ESB Head Office,
			c/o O'Doherty,		27 Fitzwilliam Street Lower,
			Warren & Associates,		Dublin 2,
			Melrose,		D02KT92
			2 Charlotte Row,		
			Gorey,		
			Wexford Y25K6R2		
			Waterways Ireland,		Gordon's Fuels,
			2 Sligo Road,		Clanbrassil Street Upper,
			Enniskillen,		Dublin 8,
			Co. Fermanagh,		D08R6TR
			BT747JY		

### **Lands Being Permanently Acquired**

Number on	Quantity,	Description, and situation of land	Owners or Reputed Owners	Lessees or Reputed Lessees	Occupiers
map deposited at NTA		• /	·	-	•
1021(3).1z (cont'd)	Area (Ha): Area (m2): Description: County: Address:	0.00162 16.2 Airspace Dublin Gordon's Fuel Depot & 32A Clanbrassil Street Upper, Dublin 8 Freehold acquisition of airspace from a level of 23.95m above Ordnance Datum Malin Head. Shown as hatched area on deposit map.			Mr. Barra Gordan, 32A Clanbrassil Street Upper, Dublin 8
1022(1).1a	Area (Ha): Area (m2): Description: County: Address:	0.06689 668.9 Access Road Dublin Public road and passage leading to Gordons Fuels, 32A Clanbrassil Street Upper, Dublin 8	Dublin City Council, Civic Offices, Wood Quay, Dublin 8, D08 RF3F  The Walsh Estate, c/o Nicola Clarke nee Plunkett, 26 Violet Hill Park, Glasnevin, Dublin 11, D11 T2H5	None	Adelphi Taverns Ltd, 30 Clanbrassil Street Lower, Dublin 8  Bodytonic Music Limited, The Back Page, 199 Phibsborough Road, Dublin 7, D07A0X2

### **Lands Being Permanently Acquired**

Number on		Description, and situation of land	Owners or Reputed Owners	Lessees or Reputed Lessees	Occupiers
map	• • • • • • • • • • • • • • • • • • • •	• /	_	•	•
deposited at					
NTA					
1022(1).1a	Area (Ha):	0.06689	Waterways Ireland,		Dawnlane Limited (T/A
(cont'd)	Area (m2):	668.9	2 Sligo Road,		Mullen Scrap),
	Description:	Access Road	Enniskillen,		31A Clanbrassil Street Upper,
	County:	Dublin	Co. Fermanagh,		Dublin 8,
	Address:	Public road and passage leading to	BT747JY		D08XY92
		Gordons Fuels, 32A Clanbrassil			
		Street Upper, Dublin 8			
					Eircom Limited,
					Eir Network Management
					Centre,
					2022 Bianconi Avenue,
					Citywest Business Campus,
					Dublin 24,
					D24HX03
					Electricity Supply Board,
					ESB Head Office,
					27 Fitzwilliam Street Lower,
					Dublin 2,
					D02KT92

### **Lands Being Permanently Acquired**

Number on	Quantity,	Description, and situation of land	Owners or Reputed Owners	Lessees or Reputed Lessees	Occupiers
map					
deposited at					
NTA		<u>,                                      </u>			
1022(1).1a	Area (Ha):	0.06689			Gordon's Fuels,
(cont'd)	Area (m2):	668.9			Clanbrassil Street Upper,
	Description:	Access Road			Dublin 8,
	County:	Dublin			D08R6TR
	Address:	Public road and passage leading to			
		Gordons Fuels, 32A Clanbrassil			
		Street Upper, Dublin 8			
					Man Of Achill, 30 Clanbrassil Street Upper, Dublin 8, D08W704
					Mr. Barra Gordan, 32A Clanbrassil Street Upper Dublin 8

### **Lands Being Permanently Acquired**

Number on	Quantity,	Description, and situation of land	Owners or Reputed Owners	<b>Lessees or Reputed Lessees</b>	Occupiers
map					
deposited at NTA					
1022(1).1a	Area (Ha):	0.06689			Mr. Fintan Meagher,
(cont'd)	Area (m2):	668.9			4 Carraig Glen,
	Description:	Access Road			Dublin 18,
	County:	Dublin			D18 T3F4
	Address:	Public road and passage leading to			
		Gordons Fuels, 32A Clanbrassil			
		Street Upper, Dublin 8			
					Ms. Lynn Kelly,
					11 Le Vere Terrace,
					Dublin 6W
					MVP,
					29 Clanbrassil Street Upper
					Dublin 8,
					D08E1X9

### **Lands Being Permanently Acquired**

Number on		Description, and situation of land	Owners or Reputed Owners	Lessees or Reputed Lessees	Occupiers
map deposited at	,	• '	-	•	-
NTA					
1022(1).1a	Area (Ha):	0.06689			The Estate of Agnes Cassidy,
(cont'd)	Area (m2):	668.9			c/o Rodney Cassidy,
	Description:	Access Road			6 Delmere,
	County:	Dublin			Enfield,
	Address:	Public road and passage leading to			Co. Meath,
		Gordons Fuels, 32A Clanbrassil			A83RH76
		Street Upper, Dublin 8			
					The Estate of Major Hume
					Grogan,
					c/o Alice Krabbe,
					Executrix,
					5 Portway Road,
					Stone,
					Aylesbury Buckinghamshire,
					England HP178RP
					The Estate of Major Hume
					Grogan,
					c/o O'Doherty,
					Warren & Associates,
					Melrose,
					2 Charlotte Row,
					Gorey,
					Wexford Y25K6R2

# **Lands Being Permanently Acquired**

Number on	Quantity,	Description, and situation of land	Owners or Reputed Owners	Lessees or Reputed Lessees	Occupiers
map deposited at NTA					
1022(1).1a (cont'd)	Area (Ha): Area (m2): Description: County: Address:	0.06689 668.9 Access Road Dublin Public road and passage leading to Gordons Fuels, 32A Clanbrassil Street Upper, Dublin 8			The Occupier, 30 Clanbrassil Street Upper, Dublin 8, Dublin 8, D08W704  Under the Cosh Ltd, The Back Page, 199 Phibsboro Road, Dublin 7, D07A0X2
1023(1).1c	Area (Ha): Area (m2): Description: County: Address:	0.00463 46.3 Commercial Dublin Green area at Harmsworth Greenmount Office Park, Harold's Cross Road, Dublin 6W	Harmsworth Limited, Unit F4, Maynooth Business Campus, Maynooth, Co. Kildare, W23X7Y5	None	Achilles Procurement Services, 1 Harmsworth, Greenmount Office Park, Harold's Cross Road, Dublin 6W, D6WTF84

### **Lands Being Permanently Acquired**

Number on map deposited at NTA		Description, and situation of land	Owners or Reputed Owners	Lessees or Reputed Lessees	Occupiers
1023(1).1c (cont'd)	Area (Ha): Area (m2): Description: County: Address:	0.00463 46.3 Commercial Dublin Green area at Harmsworth Greenmount Office Park, Harold's Cross Road, Dublin 6W	The Estate of Major Hume Grogan, c/o Alice Krabbe, Executrix, 5 Portway Road, Stone, Aylesbury Buckinghamshire, England HP178RP  The Estate of Major Hume Grogan, c/o O'Doherty, Warren & Associates, Melrose, 2 Charlotte Row, Gorey,		Aid Link, 34 Greenmount Office Park, Harold's Cross Road, Dublin 6W, D6WCX81  BKM Accountants Limited, 33 Greenmount Office Park, Harold's Cross Road, Dublin 6W, D6WP267
					Cluas Centre Limited, 31/32 Greenmount Office Park, Harold's Cross Road, Dublin 6w, D6WP289

### **Lands Being Permanently Acquired**

Number on	Quantity,	Description, and situation of land	Owners or Reputed Owners	<b>Lessees or Reputed Lessees</b>	Occupiers
map deposited at NTA					
1023(1).1c	Area (Ha):	0.00463			Forum On Public
(cont'd)	Area (m2):	46.3			Procurement In Ireland,
	Description:	Commercial			Harmsworth,
	County:	Dublin			Greenmount Office Park,
	Address:	Green area at Harmsworth			Harold's Cross Road,
		Greenmount Office Park, Harold's			Dublin 6W,
		Cross Road, Dublin 6W			D6WTF84
					Gorman Quigley & Penrose,
					31/32 Greenmount Office
					Park,
					Harold's Cross Road,
					Dublin 6W,
					D6WP289
					Greenville Procurement
					Partners Limited,
					Harmsworth,
					Greenmount Office Park,
					Harold's Cross Road,
					Dublin 6W,
					D6WTF84

### **Lands Being Permanently Acquired**

Number on	Quantity,	Description, and situation of land	Owners or Reputed Owners	Lessees or Reputed Lessees	Occupiers
map deposited at NTA					
1023(1).1c (cont'd)	Area (Ha): Area (m2): Description: County: Address:	0.00463 46.3 Commercial Dublin Green area at Harmsworth Greenmount Office Park, Harold's Cross Road, Dublin 6W			Hanlon Kilty & Co., 33 Greenmount Office Park, Harold's Cross Road, Dublin 6W, D6WP267  L.M.C. Consulting Engineers, 33 Greenmount Office Park, Harold's Cross Road, Dublin 6W, D6WP267  McDonald & Associates, 34 Greenmount Office Park, Harold's Cross Road, Dublin 6W, D6WCX81

### **Lands Being Permanently Acquired**

Number on	Quantity,	Description, and situation of land	Owners or Reputed Owners	<b>Lessees or Reputed Lessees</b>	Occupiers
map					
deposited at					
NTA					
1023(1).1c	Area (Ha):	0.00463			Moondance Productions
(cont'd)	Area (m2):	46.3			Limited,
	Description:	Commercial			33 Greenmount Office Park,
	County:	Dublin			Harold's Cross Road,
	Address:	Green area at Harmsworth			Dublin 6W,
		Greenmount Office Park, Harold's			D6WP267
		Cross Road, Dublin 6W			
					O'Donnell & Associates,
					34 Greenmount Office Park,
					Harold's Cross Road,
					Dublin 6W,
					D6WCX81
					The Irish Kennel Club CLG,
					c/o Karen Murphy,
					Fottrell House,
					Greenmount Office Park,
					Harolds Cross Road,
					Dublin 6W,
					D6W PF76
					2011170

### **Lands Being Permanently Acquired**

Number on map deposited at NTA	Quantity,	Description, and situation of land	Owners or Reputed Owners	Lessees or Reputed Lessees	Occupiers
1024(1).1z	Area (Ha): Area (m2): Description: County: Address:	0.00251 25.1 Airspace Dublin Grand Canal River at Emmet Bridge, Dublin 8 Freehold acquisition of airspace from a level of 23.95m above Ordnance Datum Malin Head. Shown as hatched area on deposit map.	Waterways Ireland, 2 Sligo Road, Enniskillen, Co. Fermanagh, BT747JY	None	Eircom Limited, Eir Network Management Centre, 2022 Bianconi Avenue, Citywest Business Campus, Dublin 24, D24HX03  Electricity Supply Board, ESB Head Office, 27 Fitzwilliam Street Lower, Dublin 2, D02KT92

### **Lands Being Permanently Acquired**

Number on map deposited at NTA		Description, and situation of land	Owners or Reputed Owners	Lessees or Reputed Lessees	Occupiers
1024(4).1z	Area (Ha): Area (m2): Description: County: Address:	0.00471 47.1 Airspace Dublin Grand Canal River at Emmet Bridge, Dublin 8 Freehold acquisition of airspace from a level of 23.95m above Ordnance Datum Malin Head. Shown as hatched area on deposit map.	Waterways Ireland, 2 Sligo Road, Enniskillen, Co. Fermanagh, BT747JY	None	Eircom Limited, Eir Network Management Centre, 2022 Bianconi Avenue, Citywest Business Campus, Dublin 24, D24HX03  Electricity Supply Board, ESB Head Office, 27 Fitzwilliam Street Lower, Dublin 2, D02KT92

### **Lands Being Permanently Acquired**

Number on	Quantity,	Description, and situation of land	Owners or Reputed Owners	Lessees or Reputed Lessees	Occupiers
map deposited at NTA					
1025(01).1i	Area (Ha): Area (m2): Description: County: Address:	0.01876 187.6 Community Dublin Grand Canal Embankment & footpath at Emmet Bridge, Dublin 8	Dublin City Council, Civic Offices, Wood Quay, Dublin 8, D08 RF3F  Waterways Ireland, 2 Sligo Road, Enniskillen, Co. Fermanagh, BT747JY	None	Eircom Limited, Eir Network Management Centre, 2022 Bianconi Avenue, Citywest Business Campus, Dublin 24, D24HX03  Electricity Supply Board, ESB Head Office, 27 Fitzwilliam Street Lower, Dublin 2, D02KT92

### **Lands Being Permanently Acquired**

Number on map deposited at NTA	Quantity,	Description, and situation of land	Owners or Reputed Owners	Lessees or Reputed Lessees	Occupiers
1025(02).1z	Area (Ha): Area (m2): Description: County: Address:	0.00075 7.5 Airspace Dublin Grand Canal Embankment & footpath at Emmet Bridge, Dublin 8 Freehold acquisition of airspace from a level of 23.95m above Ordnance Datum Malin Head. Shown as hatched area on deposit map.	Dublin City Council, Civic Offices, Wood Quay, Dublin 8, D08 RF3F  Waterways Ireland, 2 Sligo Road, Enniskillen, Co. Fermanagh, BT747JY	None	Eircom Limited, Eir Network Management Centre, 2022 Bianconi Avenue, Citywest Business Campus, Dublin 24, D24HX03  Electricity Supply Board, ESB Head Office, 27 Fitzwilliam Street Lower, Dublin 2, D02KT92

### **Lands Being Permanently Acquired**

Number on	Quantity,	Description, and situation of land	Owners or Reputed Owners	Lessees or Reputed Lessees	Occupiers
map deposited at NTA					
1025(05).1i	Area (Ha): Area (m2): Description: County: Address:	0.01835 183.5 Community Dublin Grand Canal Embankment & footpath at Emmet Bridge, Dublin 8	Dublin City Council, Civic Offices, Wood Quay, Dublin 8, D08 RF3F  Waterways Ireland, 2 Sligo Road, Enniskillen, Co. Fermanagh, BT747JY	None	Eircom Limited, Eir Network Management Centre, 2022 Bianconi Avenue, Citywest Business Campus, Dublin 24, D24HX03  Electricity Supply Board, ESB Head Office, 27 Fitzwilliam Street Lower, Dublin 2, D02KT92

### **Lands Being Permanently Acquired**

Number on map deposited at NTA	Quantity,	Description, and situation of land	Owners or Reputed Owners	Lessees or Reputed Lessees	Occupiers
1025(06).1z	Area (Ha): Area (m2): Description: County: Address:	0.00163 16.3 Airspace Dublin Grand Canal Embankment & footpath at Emmet Bridge, Dublin 8 Freehold acquisition of airspace from a level of 23.95m above Ordnance Datum Malin Head. Shown as hatched area on deposit map.	Dublin City Council, Civic Offices, Wood Quay, Dublin 8, D08 RF3F  Waterways Ireland, 2 Sligo Road, Enniskillen, Co. Fermanagh, BT747JY	None	Owner(s)  Eircom Limited, Eir Network Management Centre, 2022 Bianconi Avenue, Citywest Business Campus, Dublin 24, D24HX03  Electricity Supply Board, ESB Head Office, 27 Fitzwilliam Street Lower, Dublin 2, D02KT92

## **Lands Being Permanently Acquired**

Number on	Quantity,	Description, and situation of land	Owners or Reputed Owners	Lessees or Reputed Lessees	Occupiers
map deposited at NTA					
1025(10).1i	Area (Ha): Area (m2): Description: County: Address:	0.00457 45.7 Community Dublin Grand Canal Embankment & footpath at Emmet Bridge, Dublin 8	Dublin City Council, Civic Offices, Wood Quay, Dublin 8, D08 RF3F  Waterways Ireland, 2 Sligo Road, Enniskillen, Co. Fermanagh, BT747JY	None	Eircom Limited, Eir Network Management Centre, 2022 Bianconi Avenue, Citywest Business Campus, Dublin 24, D24HX03  Electricity Supply Board, ESB Head Office, 27 Fitzwilliam Street Lower, Dublin 2, D02KT92

### **Lands Being Permanently Acquired**

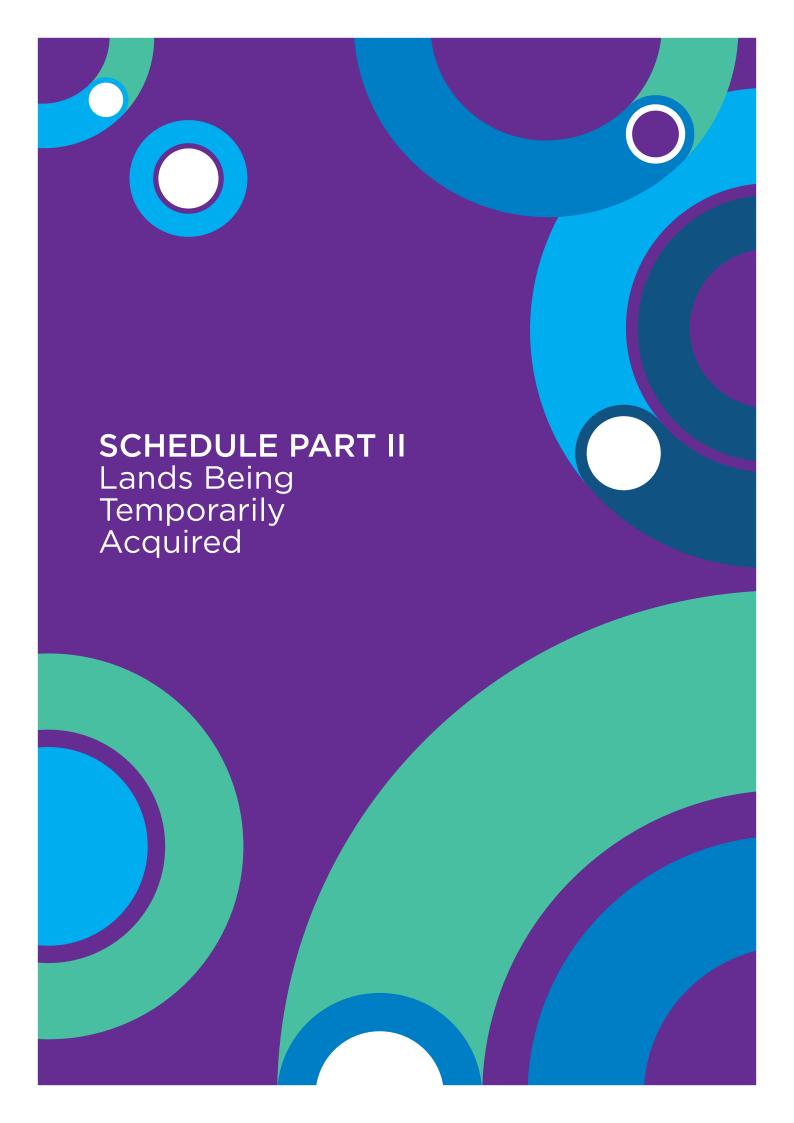
Number on map deposited at NTA	Quantity,	Description, and situation of land	Owners or Reputed Owners	Lessees or Reputed Lessees	Occupiers
NTA 1025(11).1z	Area (Ha): Area (m2): Description: County: Address:	0.00117 11.7 Airspace Dublin Grand Canal Embankment & footpath at Emmet Bridge, Dublin 8 Freehold acquisition of airspace from a level of 23.95m above Ordnance Datum Malin Head. Shown as hatched area on deposit map.	Dublin City Council, Civic Offices, Wood Quay, Dublin 8, D08 RF3F  Waterways Ireland, 2 Sligo Road, Enniskillen, Co. Fermanagh, BT747JY	None	Eircom Limited, Eir Network Management Centre, 2022 Bianconi Avenue, Citywest Business Campus, Dublin 24, D24HX03  Electricity Supply Board, ESB Head Office, 27 Fitzwilliam Street Lower, Dublin 2,

### **Lands Being Permanently Acquired**

Number on	Quantity,	Description, and situation of land	Owners or Reputed Owners	Lessees or Reputed Lessees	Occupiers
map deposited at NTA	, , , , , , , , , , , , , , , , , , ,	• /			-
1027(1).1d	Area (Ha): Area (m2): Description: County: Address:	0.01010 101.0 House Garden Dublin 24-28 Clanbrassil Street Upper, Portobello, Dublin 8	Dublin City Council, Civic Offices, Wood Quay, Dublin 8, D08 RF3F  Mr. Donnacha McCormack, Glenbrook Lodge, Rathfarnham, Dublin 14  Mr. Eoin McCormack, 38 Braemor Park, Churchtown, Dublin 14, D14F6C2	None	Owner(s)  Mr. James Hynes, 28 Clanbrassil Street Upper, Dublin 8, D08WDF8  Mr. Joseph McGrath, 27 Clanbrassil Street Upper, Dublin 8, D08W9TW

### **Lands Being Permanently Acquired**

Quantity,	Description, and situation of land	Owners or Reputed Owners	<b>Lessees or Reputed Lessees</b>	Occupiers
Area (Ha):	0.01010	Mrs. Patricia Reilly,		Tekken Security,
Area (m2):	101.0	25 Clanbrassil Street Upper,		26 Clanbrassil Street Upper,
Description:	House Garden	Dublin 8,		Dublin 8,
County:	Dublin	D08V6X8		D08FN53
Address:	24-28 Clanbrassil Street Upper,			
	Portobello, Dublin 8			
				The Occupier,
				24 Clanbrassil Street Upper,
				Dublin 8,
				D08X6F3
				The Occupier,
				26 Clanbrassil Street Upper,
				Dublin 8,
				D08FN53
	Area (Ha): Area (m2): Description: County:	Area (Ha):  Area (m2):  Description:  County:  Address:  0.01010  House Garden  Dublin  24-28 Clanbrassil Street Upper,	Area (Ha):  Area (m2):  Description:  County:  Address:  O.01010  Mrs. Patricia Reilly,  25 Clanbrassil Street Upper,  Dublin 8,  Dublin 8,  Dublin 9  Dubli	Area (Ha):  O.01010  Area (m2): Description: House Garden Dublin County: Dublin



### **SCHEDULE**

# **PART II**

## **Lands Being Temporarily Acquired**

### **Lands Being Temporarily Acquired**

Number on	Quantity,	Description, and situation of land	Owners or Reputed Owners	Lessees or Reputed Lessees	Occupiers
map deposited at NTA					
NTA 1002(2).2a	Area (Ha): Area (m2): Description: County: Address:	0.03257 325.7 Access Road Dublin Road at Mount Argus Square Apartments, Mount Argus Way, Dublin 6W	Mr. Damien Monaghan, 122 Stepaside Park, Stepaside, Dublin 18, D18 PY17  Mr. James Monaghan, Ballinteer Lodge, Ballinteer Road, Dublin 16, D16 V9R6  The Monte Argentario Trust CLG, Provincial Office,	Dublin City Council, Civic Offices, Wood Quay, Dublin 8, D08 RF3F  Mr. Damien Monaghan, 122 Stepaside Park, Stepaside, Dublin 18, D18 PY17  Mr. James Monaghan, Ballinteer Lodge, Ballinteer Road,	Miss. Anne Marie O'Neill, 3 Mount Argus Square, Mount Argus Way, Dublin 6W, D6W YV10  Miss. Colette Fahey, 19 Mount Argus Square, Mount Argus Way, Dublin 6W, D6W E446  Miss. Grace Kerr, 10 Mount Argus Square, Mount Argus Square, Mount Argus Square,
			St. Paul's Retreat, Mount Argus, Dublin 6	Dublin 16, D16 V9R6	Dublin 6W, D6W C935

### **Lands Being Temporarily Acquired**

Number on	Quantity,	Description, and situation of land	Owners or Reputed Owners	<b>Lessees or Reputed Lessees</b>	Occupiers
map deposited at NTA					
1002(2).2a	Area (Ha):	0.03257		Stoneboat Property	Miss. Karen Sheil,
(cont'd)	Area (m2):	325.7		Management Clg,	9 Mount Argus Square,
	Description:	Access Road		Unit 2 Ballinteer Business	Mount Argus Way,
	County:	Dublin		Centre,	Dublin 6W,
	Address:	Road at Mount Argus Square		Ballinteer Avenue,	D6W F662
		Apartments, Mount Argus Way, Dublin 6W		Dublin 16	
					Miss. Niamh O'Connor,
					6 Mount Argus Square,
					Mount Argus Way,
					Dublin 6W,
					D6W YX53
					Mr. Aidan Morris,
					12 Mount Argus Square,
					Mount Argus Way,
					Dublin 6W,
					D6W W953

### **Lands Being Temporarily Acquired**

Number on	Quantity,	Description, and situation of land	Owners or Reputed Owners	<b>Lessees or Reputed Lessees</b>	Occupiers
map deposited at NTA					
N1A 1002(2).2a (cont'd)	Area (Ha): Area (m2): Description: County: Address:	0.03257 325.7 Access Road Dublin Road at Mount Argus Square Apartments, Mount Argus Way, Dublin 6W			Mr. Alan McDonagh, 17 Mount Argus Square, Mount Argus Way, Dublin 6W, D6W HX64  Mr. Damien Monaghan, 14 Mount Argus Square, Mount Argus Way, Dublin 6W, D6W VX23  Mr. Damien Monaghan, 16 Mount Argus Square,
					Mount Argus Way, Dublin 6w, D6WHY30

### **Lands Being Temporarily Acquired**

Number on	Quantity,	Description, and situation of land	Owners or Reputed Owners	Lessees or Reputed Lessees	Occupiers
map deposited at NTA					
1002(2).2a	Area (Ha):	0.03257			Mr. Eamonn Clinton,
(cont'd)	Area (m2):	325.7			5 Mount Argus Square,
	Description:	Access Road			Mount Argus Way,
	County:	Dublin			Dublin 6W,
	Address:	Road at Mount Argus Square Apartments, Mount Argus Way, Dublin 6W			D6W F894
					Mr. Frank Crowley,
					Knockbrack,
					Monaseed,
					Co. Wexford,
					Y25R5V9
					Mr. James Monaghan,
					18 Mount Argus Square,
					Mount Argus Way,
					Dublin 6W,
					D6W XY83

### **Lands Being Temporarily Acquired**

Number on	Quantity,	Description, and situation of land	Owners or Reputed Owners	Lessees or Reputed Lessees	Occupiers
map deposited at NTA					
1002(2).2a (cont'd)	Area (Ha): Area (m2): Description: County:	0.03257 325.7 Access Road Dublin			Mr. John Moylan, 11 Mount Argus Square, Mount Argus Way, Dublin 6W,
	Address:	Road at Mount Argus Square Apartments, Mount Argus Way, Dublin 6W			D6W YX26
					Mr. Niall O'Lideadha, 15 Mount Argus Square, Mount Argus Way, Dublin 6w, D6WX276
					Mr. Paul Cashman, 25 Airfield Road, Rathgar, Dublin 6, D06D2W3

### **Lands Being Temporarily Acquired**

Number on	Quantity,	Description, and situation of land	Owners or Reputed Owners	Lessees or Reputed Lessees	Occupiers
map deposited at NTA					
1002(2).2a (cont'd)	Area (Ha): Area (m2): Description: County: Address:	0.03257 325.7 Access Road Dublin Road at Mount Argus Square Apartments, Mount Argus Way, Dublin 6W			Mr. Paul Kerr, 10 Mount Argus Square, Mount Argus Way, Dublin 6W, D6W C935  Mr. Paul O'Donnell, 11 Mount Argus Square, Mount Argus Way, Dublin 6W, D6W YX26  Mr. Stephen O'Donnell, 21 Mount Argus Square, Mount Argus Way, Dublin 6W, D6W P282

### **Lands Being Temporarily Acquired**

Number on	Quantity,	Description, and situation of land	Owners or Reputed Owners	<b>Lessees or Reputed Lessees</b>	Occupiers
map deposited at NTA					
1002(2).2a (cont'd)	Area (Ha): Area (m2): Description: County: Address:	0.03257 325.7 Access Road Dublin Road at Mount Argus Square Apartments, Mount Argus Way, Dublin 6W			Mr. Sylvian Borel, 20 Mount Argus Square, Mount Argus Way, Dublin 6W, D6W HR24  Mr. William O'Brien, 7 Mount Argus Square, Mount Argus Way, Dublin 6w, D6WT228  Mrs. Adrienne Monaghan, 18 Mount Argus Square, Mount Argus Way, Dublin 6W, D6W XY83

### **Lands Being Temporarily Acquired**

		sisting of a nouse or nouses until for num		, <del></del>	*
Number on	Quantity,	Description, and situation of land	Owners or Reputed Owners	Lessees or Reputed Lessees	Occupiers
map					
deposited at					
NTA					
1002(2).2a	Area (Ha):	0.03257			Mrs. Eleanor Monaghan,
(cont'd)	Area (m2):	325.7			14 Mount Argus Square,
	Description:	Access Road			Mount Argus Way,
	County:	Dublin			Dublin 6W,
	Address:	Road at Mount Argus Square			D6W VX23
		Apartments, Mount Argus Way,			
		Dublin 6W			
					Mrs. Helen Borel,
					20 Mount Argus Square,
					Mount Argus Way,
					Dublin 6w,
					D6WHR24
					Ms. Azucena Yague Revilla,
					12 Mount Argus Square,
					Mount Argus Way,
					Dublin 6w,
					D6WW953

### **Lands Being Temporarily Acquired**

Number on	Quantity,	Description, and situation of land	Owners or Reputed Owners	Lessees or Reputed Lessees	Occupiers
map deposited at NTA					
1002(2).2a (cont'd)	Area (Ha): Area (m2): Description: County: Address:	0.03257 325.7 Access Road Dublin Road at Mount Argus Square Apartments, Mount Argus Way, Dublin 6W			Ms. Caitriona Dempsey, 1 Mount Argus Square, Mount Argus Way, Dublin 6W, D6W PK37  Ms. Celina McLaughlin, 3 Mount Argus Square, Mount Argus Way, Dublin 6W, D6WYV10  Ms. Eleanor Monaghan, 16 Mount Argus Square, Mount Argus Way, Dublin 6W, D6WHY30

### **Lands Being Temporarily Acquired**

Number on	Quantity,	Description, and situation of land	Owners or Reputed Owners	Lessees or Reputed Lessees	Occupiers
map deposited at NTA					
N1A 1002(2).2a (cont'd)	Area (Ha): Area (m2): Description: County: Address:	0.03257 325.7 Access Road Dublin Road at Mount Argus Square Apartments, Mount Argus Way, Dublin 6W			Ms. Patricia Cordelle, 13 Mount Argus Square, Mount Argus Way, Dublin 6W, D6W YP08  Ms. Paula Brady, 4 Mount Argus Square, Mount Argus Way, Dublin 6W, D6W NN92
					Office of Public Works, Head Office, Jonathan Swift Street, Trim, Co. Meath, C15 NX36

### **Lands Being Temporarily Acquired**

Number on	Quantity,	Description, and situation of land	Owners or Reputed Owners	Lessees or Reputed Lessees	Occupiers
map deposited at NTA					
(cont'd) A	Area (Ha): Area (m2):	0.03257 325.7			Paramount Estates Limited, 7A Saint Kieran's Enterprise
C	Description: County: Address:	Access Road Dublin Road at Mount Argus Square Apartments, Mount Argus Way, Dublin 6W			Centre, Furze Road, Sandyford Business Park, Dublin 18, Dublin, D18F2Y3  Siun Tobin, 2 Mount Argus Square, Mount Argus Way, Dublin 6W, D6W VY82  The Occupier, 14 Mount Argus Square, Mount Argus Way, Dublin 6w, Doby Square, Mount Argus Way, Dublin 6w, D6WVX23

### **Lands Being Temporarily Acquired**

Number on	Quantity,	Description, and situation of land	Owners or Reputed Owners	<b>Lessees or Reputed Lessees</b>	Occupiers
map deposited at NTA					
1002(2).2a (cont'd)	Area (Ha): Area (m2): Description: County: Address:	0.03257 325.7 Access Road Dublin Road at Mount Argus Square Apartments, Mount Argus Way, Dublin 6W			The Occupier, 16 Mount Argus Square, Mount Argus Way, Dublin 6w, D6WHY30  The Occupier, 4 Mount Argus Square, Mount Argus Way, Dublin 6W, D6W NN92  The Occupier, 8 Mount Argus Square, Mount Argus Square, Mount Argus Way, Dublin 6w,

## **Lands Being Temporarily Acquired**

Number on map deposited at NTA	Quantity,	Description, and situation of land	Owners or Reputed Owners	Lessees or Reputed Lessees	Occupiers
1002(3).2g	Area (Ha): Area (m2): Description: County: Address:	0.01768 176.8 Riverbed Dublin Road at Mount Argus Square Apartments, Mount Argus Way, Dublin 6W	Mr. Damien Monaghan, 122 Stepaside Park, Stepaside, Dublin 18, D18 PY17  Mr. James Monaghan, Ballinteer Lodge, Ballinteer Road, Dublin 16, D16 V9R6  The Monte Argentario Trust CLG, Provincial Office, St. Paul's Retreat, Mount Argus, Dublin 6	Dublin City Council, Civic Offices, Wood Quay, Dublin 8, D08 RF3F  Mr. Damien Monaghan, 122 Stepaside Park, Stepaside, Dublin 18, D18 PY17  Mr. James Monaghan, Ballinteer Lodge, Ballinteer Road, Dublin 16, D16 V9R6	Miss. Anne Marie O'Neill, 3 Mount Argus Square, Mount Argus Way, Dublin 6W, D6W YV10  Miss. Colette Fahey, 19 Mount Argus Square, Mount Argus Way, Dublin 6W, D6W E446  Miss. Grace Kerr, 10 Mount Argus Square, Mount Argus Way, Dublin 6W, D6W C935

### **Lands Being Temporarily Acquired**

Number on	Quantity,	Description, and situation of land	Owners or Reputed Owners	<b>Lessees or Reputed Lessees</b>	Occupiers
map deposited at NTA					
1002(3).2g	Area (Ha):	0.01768		Stoneboat Property	Miss. Karen Sheil,
(cont'd)	Area (m2):	176.8		Management Clg,	9 Mount Argus Square,
	Description:	Riverbed		Unit 2 Ballinteer Business	Mount Argus Way,
	County:	Dublin		Centre,	Dublin 6W,
	Address:	Road at Mount Argus Square		Ballinteer Avenue,	D6W F662
		Apartments, Mount Argus Way, Dublin 6W		Dublin 16	
					Miss. Niamh O'Connor,
					6 Mount Argus Square,
					Mount Argus Way,
					Dublin 6W,
					D6W YX53
					Mr. Aidan Morris,
					12 Mount Argus Square,
					Mount Argus Way,
					Dublin 6W,
					D6W W953

### **Lands Being Temporarily Acquired**

Number on	Quantity,	Description, and situation of land	Owners or Reputed Owners	Lessees or Reputed Lessees	Occupiers
map deposited at NTA					
1002(3).2g (cont'd)	Area (Ha): Area (m2): Description: County: Address:	0.01768 176.8 Riverbed Dublin Road at Mount Argus Square Apartments, Mount Argus Way, Dublin 6W			Mr. Alan McDonagh, 17 Mount Argus Square, Mount Argus Way, Dublin 6W, D6W HX64
					Mr. Damien Monaghan, 14 Mount Argus Square, Mount Argus Way, Dublin 6W, D6W VX23  Mr. Damien Monaghan, 16 Mount Argus Square, Mount Argus Way, Dublin 6w, D6WHY30

### **Lands Being Temporarily Acquired**

Number on	Quantity,	Description, and situation of land	Owners or Reputed Owners	<b>Lessees or Reputed Lessees</b>	Occupiers
map deposited at NTA					
1002(3).2g	Area (Ha):	0.01768			Mr. Eamonn Clinton,
(cont'd)	Area (m2):	176.8			5 Mount Argus Square,
	Description:	Riverbed			Mount Argus Way,
	County:	Dublin			Dublin 6W,
	Address:	Road at Mount Argus Square Apartments, Mount Argus Way, Dublin 6W			D6W F894
					Mr. Frank Crowley,
					Knockbrack,
					Monaseed,
					Co. Wexford,
					Y25R5V9
					Mr. James Monaghan,
					18 Mount Argus Square,
					Mount Argus Way,
					Dublin 6W,
					D6W XY83

### **Lands Being Temporarily Acquired**

Number on	Quantity,	Description, and situation of land	Owners or Reputed Owners	Lessees or Reputed Lessees	Occupiers
map deposited at NTA					
1002(3).2g (cont'd)	Area (Ha): Area (m2): Description: County: Address:	0.01768 176.8 Riverbed Dublin Road at Mount Argus Square Apartments, Mount Argus Way, Dublin 6W			Mr. John Moylan, 11 Mount Argus Square, Mount Argus Way, Dublin 6W, D6W YX26  Mr. Niall O'Lideadha, 15 Mount Argus Square, Mount Argus Way, Dublin 6w, D6WX276  Mr. Paul Cashman, 25 Airfield Road, Rathgar, Dublin 6, D06D2W3

### **Lands Being Temporarily Acquired**

Number on	Quantity,	Description, and situation of land	Owners or Reputed Owners	Lessees or Reputed Lessees	Occupiers
map deposited at NTA					
1002(3).2g (cont'd)	Area (Ha): Area (m2): Description: County: Address:	0.01768 176.8 Riverbed Dublin Road at Mount Argus Square Apartments, Mount Argus Way, Dublin 6W			Mr. Paul Kerr, 10 Mount Argus Square, Mount Argus Way, Dublin 6W, D6W C935  Mr. Paul O'Donnell, 11 Mount Argus Square, Mount Argus Way, Dublin 6W, D6W YX26  Mr. Stephen O'Donnell, 21 Mount Argus Square, Mount Argus Way, Dublin 6W, D6W P282

### **Lands Being Temporarily Acquired**

Area (Ha): Area (m2): Description: County: Address:	0.01768 176.8 Riverbed Dublin Road at Mount Argus Square Apartments, Mount Argus Way,			Mr. Sylvian Borel, 20 Mount Argus Square, Mount Argus Way, Dublin 6W, D6W HR24
	Dubini OW			Mr. William O'Brien, 7 Mount Argus Square, Mount Argus Way, Dublin 6w, D6WT228  Mrs. Adrienne Monaghan, 18 Mount Argus Square, Mount Argus Way,
	Area (m2): Description: County:	Area (m2): 176.8  Description: Riverbed  County: Dublin  Address: Road at Mount Argus Square	Area (m2): 176.8  Description: Riverbed  County: Dublin  Address: Road at Mount Argus Square Apartments, Mount Argus Way,	Area (m2): 176.8  Description: Riverbed  County: Dublin  Address: Road at Mount Argus Square  Apartments, Mount Argus Way,

### **Lands Being Temporarily Acquired**

Number on	Quantity,	Description, and situation of land	Owners or Reputed Owners	<b>Lessees or Reputed Lessees</b>	Occupiers
map deposited at NTA					
1002(3).2g (cont'd)	Area (Ha): Area (m2): Description: County: Address:	0.01768 176.8 Riverbed Dublin Road at Mount Argus Square Apartments, Mount Argus Way, Dublin 6W			Mrs. Eleanor Monaghan, 14 Mount Argus Square, Mount Argus Way, Dublin 6W, D6W VX23
					Mrs. Helen Borel, 20 Mount Argus Square, Mount Argus Way, Dublin 6w, D6WHR24  Ms. Azucena Yague Revilla, 12 Mount Argus Square, Mount Argus Way, Dublin 6w, D6WW953

### **Lands Being Temporarily Acquired**

Number on	Quantity,	Description, and situation of land	Owners or Reputed Owners	<b>Lessees or Reputed Lessees</b>	Occupiers
map deposited at NTA					
1002(3).2g (cont'd)	Area (Ha): Area (m2): Description: County: Address:	0.01768 176.8 Riverbed Dublin Road at Mount Argus Square Apartments, Mount Argus Way, Dublin 6W			Ms. Caitriona Dempsey, 1 Mount Argus Square, Mount Argus Way, Dublin 6W, D6W PK37
					Ms. Celina McLaughlin, 3 Mount Argus Square, Mount Argus Way, Dublin 6W, D6WYV10 Ms. Eleanor Monaghan, 16 Mount Argus Square, Mount Argus Way, Dublin 6w, D6WHY30

### **Lands Being Temporarily Acquired**

Number on	Quantity,	Description, and situation of land	Owners or Reputed Owners	<b>Lessees or Reputed Lessees</b>	Occupiers
map deposited at NTA					
1002(3).2g (cont'd)	Area (Ha): Area (m2): Description: County: Address:	0.01768 176.8 Riverbed Dublin Road at Mount Argus Square Apartments, Mount Argus Way, Dublin 6W			Ms. Patricia Cordelle, 13 Mount Argus Square, Mount Argus Way, Dublin 6W, D6W YP08
					Ms. Paula Brady, 4 Mount Argus Square, Mount Argus Way, Dublin 6W, D6W NN92
					Office of Public Works, Head Office, Jonathan Swift Street, Trim, Co. Meath, C15 NX36

### **Lands Being Temporarily Acquired**

Number on	Quantity,	Description, and situation of land	Owners or Reputed Owners	Lessees or Reputed Lessees	Occupiers
map deposited at NTA					
1002(3).2g	Area (Ha):	0.01768			Paramount Estates Limited,
(cont'd)	Area (m2):	176.8			7A Saint Kieran's Enterprise
	Description:	Riverbed			Centre,
	County:	Dublin			Furze Road,
	Address:	Road at Mount Argus Square			Sandyford Business Park,
		Apartments, Mount Argus Way,			Dublin 18,
		Dublin 6W			Dublin,
					D18F2Y3
					Siun Tobin,
					2 Mount Argus Square,
					Mount Argus Way,
					Dublin 6W,
					D6W VY82
					The Occupier,
					14 Mount Argus Square,
					Mount Argus Way,
					Dublin 6w,
					D6WVX23

### **Lands Being Temporarily Acquired**

Number on	Quantity,	Description, and situation of land	Owners or Reputed Owners	Lessees or Reputed Lessees	Occupiers
map deposited at NTA					
1002(3).2g	Area (Ha):	0.01768			The Occupier,
(cont'd)	Area (m2):	176.8			16 Mount Argus Square,
	Description:	Riverbed			Mount Argus Way,
	County:	Dublin			Dublin 6w,
	Address:	Road at Mount Argus Square Apartments, Mount Argus Way, Dublin 6W			D6WHY30
					The Occupier,
					4 Mount Argus Square,
					Mount Argus Way,
					Dublin 6W,
					D6W NN92
					The Occupier,
					8 Mount Argus Square,
					Mount Argus Way,
					Dublin 6w,
					D6WE434

### **Lands Being Temporarily Acquired**

Number on	Quantity,	Description, and situation of land	Owners or Reputed Owners	Lessees or Reputed Lessees	Occupiers
map deposited at					
NTA					
1003(2).2d	Area (Ha): Area (m2): Description: County: Address:	0.00161 16.1 House Garden Dublin 61 Harolds Cross Road, Dublin 6W, D6W R802	Dublin City Council, Civic Offices, Wood Quay, Dublin 8, D08 RF3F	None	Ms. Eileen Brosnan, 61 Harold's Cross Road, Dublin 6W
1004(2).2d	Area (Ha): Area (m2): Description: County: Address:	0.00104 10.4 House Garden Dublin 59 Harolds Cross Road, Dublin 6W, D6W KV61	Dublin City Council, Civic Offices, Wood Quay, Dublin 8, D08 RF3F	None	Mr. Peter Kelly, 59 Harolds Cross Road, Dublin 6W
		Dow Kvoi			Mrs. Breege Kelly, 59 Harold's Cross Road, Dublin 6W, D6W KV61

### **Lands Being Temporarily Acquired**

Number on map deposited at	Quantity,	Description, and situation of land	Owners or Reputed Owners	Lessees or Reputed Lessees	Occupiers
NTA					
1005(2).2d	Area (Ha): Area (m2): Description: County: Address:	0.00100 10.0 House Garden Dublin 57 Harolds Cross Road, Dublin 6W, D6W TW88	Dublin City Council, Civic Offices, Wood Quay, Dublin 8, D08 RF3F	None	Ms. Sinead Fitzpatrick, 57 Harold's Cross Road, Dublin 6W
1006(2).2d	Area (Ha): Area (m2): Description: County: Address:	0.00142 14.2 House Garden Dublin 55 Harold's Cross Road, Dublin 6W, D6WYV57	Dublin City Council, Civic Offices, Wood Quay, Dublin 8, D08 RF3F	None	Ms. Roisin McGlinchey, 55 Harold's Cross Road, Dublin 6W
1007(2).2d	Area (Ha): Area (m2): Description: County: Address:	0.00153 15.3 House Garden Dublin 53 Harolds Cross Road, Dublin 6W, D6W XK51	Dublin City Council, Civic Offices, Wood Quay, Dublin 8, D08 RF3F	None	Mr. Richard Delaney, 20 Brickfield Drive, Crumlin, Dublin 12, D12RY22

### **Lands Being Temporarily Acquired**

Number on	Quantity, Description, and situation of land		Owners or Reputed Owners	Lessees or Reputed Lessees	Occupiers
map					
deposited at					
NTA			16 500		
1007(2).2d	Area (Ha):	0.00153	Mr. Richard Delaney,		The Occupier,
(cont'd)	Area (m2):	15.3	20 Brickfield Drive,		53 Harold's Cross Road,
	Description:	House Garden	Crumlin,		Dublin 6W,
	County:	Dublin	Dublin 12,		D6WXK51
	Address:	53 Harolds Cross Road, Dublin 6W,	D12RY22		
		D6W XK51			
1008(2).2d	Area (Ha):	0.00102	Dublin City Council,	None	Mr. Bernard Hennessy,
	Area (m2):	10.2	Civic Offices,		51 Harold's Cross Road,
	Description:	House Garden	Wood Quay,		Dublin 6W
	County:	Dublin	Dublin 8,		
	Address:	51 Harolds Cross Road, Dublin 6W,	D08 RF3F		
		D6W T257			
			M. D		M. Al'. D.
			Mr. Bernard Hennessy,		Ms. Alice Ryan,
			51 Harold's Cross Road,		51 Harold's Cross Road,
			Dublin 6W		Dublin 6W,
					D6WT257

## **Lands Being Temporarily Acquired**

Number on map	Quantity, Description, and situation of land		Owners or Reputed Owners	Lessees or Reputed Lessees	Occupiers
deposited at NTA					
1008(2).2d (cont'd)	Area (Ha): Area (m2): Description: County: Address:	0.00102 10.2 House Garden Dublin 51 Harolds Cross Road, Dublin 6W, D6W T257	Ms. Alice Ryan, 51 Harold's Cross Road, Dublin 6W, D6WT257		
1009(2).2d	Area (Ha): Area (m2): Description: County: Address:	0.00104 10.4 House Garden Dublin 49 Harolds Cross Road, Dublin 6W, D6W V209	Dublin City Council, Civic Offices, Wood Quay, Dublin 8, D08 RF3F	None	Ms. Dympna Bohan, 81 Broadford Lawn, Ballinteer, Dublin 16, D16Y220
			Ms. Dympna Bohan, 81 Broadford Lawn, Ballinteer, Dublin 16, D16Y220		The Estate of Mary Bohan, 49 Harold's Cross Road, Dublin 6W, D6W V209

### **Lands Being Temporarily Acquired**

Number on	Quantity,	Description, and situation of land	Owners or Reputed Owners	Lessees or Reputed Lessees	Occupiers
map deposited at NTA					
1009(2).2d	Area (Ha):	0.00104	The Estate of Mary Bohan,		
(cont'd)	Area (m2):	10.4	49 Harold's Cross Road,		
	Description:	House Garden	Dublin 6W,		
	County:	Dublin	D6W V209		
	Address:	49 Harolds Cross Road, Dublin 6W,			
		D6W V209			
1010(2).2d	Area (Ha):	0.00102	Dublin City Council,	None	Ms. Anna Walsh,
	Area (m2):	10.2	Civic Offices,		47 Harold's Cross Road,
	Description:	House Garden	Wood Quay,		Dublin 6W
	County:	Dublin	Dublin 8,		
	Address:	47 Harolds Cross Road, Dublin 6W,	D08 RF3F		
		D6W KA02			
			Ms. Anna Walsh,		
			47 Harold's Cross Road,		
			Dublin 6W		

### **Lands Being Temporarily Acquired**

Number on	Quantity,	Description, and situation of land	Owners or Reputed Owners	Lessees or Reputed Lessees	Occupiers
map					
deposited at					
NTA					
1011(2).2d	Area (Ha):	0.00105	Dublin City Council,	None	Mr. Joseph Byrne,
	Area (m2):	10.5	Civic Offices,		45 Harold's Cross Road,
	Description:	House Garden	Wood Quay,		Dublin 6W
	County:	Dublin	Dublin 8,		
	Address:	45 Harolds Cross Road, Dublin 6W,	D08 RF3F		
		D6W RR25			
			Mr. Joseph Byrne,		Ms. Alice Byrne,
			45 Harold's Cross Road,		45 Harold's Cross Road,
			Dublin 6W		Dublin 6W
			Ms. Alice Byrne,		
			45 Harold's Cross Road,		
			Dublin 6W		

### **Lands Being Temporarily Acquired**

Number on map deposited at	Quantity,	Description, and situation of land	Owners or Reputed Owners	Lessees or Reputed Lessees	Occupiers
<b>NTA</b> 1012(2).2d	Area (Ha): Area (m2): Description: County: Address:	0.00157 15.7 House Garden Dublin 43 Harolds Cross Road, Dublin 6W, D6W TF38	Dublin City Council, Civic Offices, Wood Quay, Dublin 8, D08 RF3F  Mr. Paul Dundon, 43 Harold's Cross Road, Dublin 6W	None	Mr. Paul Dundon, 43 Harold's Cross Road, Dublin 6W
1013(2).2d	Area (Ha): Area (m2): Description: County: Address:	0.00141 14.1 House Garden Dublin 41 Harolds Cross Road, Dublin 6W, D6W NR53	Dublin City Council, Civic Offices, Wood Quay, Dublin 8, D08 RF3F	None	Ms. Thelma Byrne, 41 Harold's Cross Road, Dublin 6W, D6WNR53

## **Lands Being Temporarily Acquired**

Number on	Quantity,	Description, and situation of land	Owners or Reputed Owners	Lessees or Reputed Lessees	Occupiers
map deposited at NTA					
1014(2).2d	Area (Ha): Area (m2): Description: County: Address:	0.00099 9.9 House Garden Dublin 39 Harolds Cross Road, Dublin 6W, D6W YY29	Dublin City Council, Civic Offices, Wood Quay, Dublin 8, D08 RF3F	None	Miss. Maeve Doyle, 39 Harold's Cross Road, Dublin 6W  Mr. John Doyle, 39 Harold's Cross Road, Dublin 6W
1015(2).2d	Area (Ha): Area (m2): Description: County: Address:	0.00105 10.5 House Garden Dublin 37 Harolds Cross Road, Dublin 6W, D6W E512	Dublin City Council, Civic Offices, Wood Quay, Dublin 8, D08 RF3F	None	Miss. Lisa Harington, 37 Harold's Cross Road, Dublin 6W

## **Lands Being Temporarily Acquired**

Number on	Quantity,	Description, and situation of land	Owners or Reputed Owners	<b>Lessees or Reputed Lessees</b>	Occupiers
map					
deposited at					
NTA					
1015(2).2d	Area (Ha):	0.00105			The Occupier,
(cont'd)	Area (m2):	10.5			37 Harold's Cross Road,
	Description:	House Garden			Dublin 6W,
	County:	Dublin			D6WE512
	Address:	37 Harolds Cross Road, Dublin 6W,			
		D6W E512			
1016(2).2d	Area (Ha):	0.00162	Dublin City Council,	None	Miss. Melissa Meehan,
1010(2).20	Area (m2):	16.2	Civic Offices,	1,010	35 Harold's Cross Road,
	Description:	House Garden	Wood Quay,		Dublin 6W
	County:	Dublin	Dublin 8,		
	Address:	35 Harolds Cross Road, Dublin 6W,	D08 RF3F		
		D6W K407			
		Down Inter			
					The Occupier,
					35 Harold's Cross Road,
					Dublin 6W,
					D6WK407

## **Lands Being Temporarily Acquired**

Number on	Quantity,	Description, and situation of land	Owners or Reputed Owners	Lessees or Reputed Lessees	Occupiers
map deposited at NTA					
1017(2).2d	Area (Ha): Area (m2): Description: County: Address:	0.00266 26.6 House Garden Dublin 33 Harolds Cross Road, Dublin 6W, D6W F212	Dublin City Council, Civic Offices, Wood Quay, Dublin 8, D08 RF3F	None	Miss. Deirdre Pender, 33 Harold's Cross Road, Dublin 6W
1018(2).2d	Area (Ha): Area (m2): Description: County: Address:	0.00953 95.3 House Garden Dublin Footpath to front of Greenmount Close, Dublin 6W	Focus Housing Association CLG, 9-12 High Street, Dublin 8, D08 E1W0	Life In Motion Limited, 1 Terenure Place, Terenure, Dublin 6W, D6WFN23	Anne O'Flaherty, 28 Greenmount Close, Dublin 6W, D6WKV12
			Miss. Niamh Draper, 2 Howick Park Avenue, Penwortham, Preston, PR1 OLS, England		Glen Zhang, 21 Greenmount Close, Churchtown, Dublin 6W, D6WKF21

## **Lands Being Temporarily Acquired**

Number on	Quantity,	Description, and situation of land	Owners or Reputed Owners	<b>Lessees or Reputed Lessees</b>	Occupiers
map					
deposited at					
NTA					
1018(2).2d	Area (Ha):	0.00953	Mr. Jeff Draper,		Li Zhang,
(cont'd)	Area (m2):	95.3	2 Howick Park Avenue,		21 Greenmount Close,
	Description:	House Garden	Penwortham,		Harold's Cross Road,
	County:	Dublin	Preston,		Dublin 6W,
	Address:	Footpath to front of Greenmount	PR1 OLS,		D6WKF21
		Close, Dublin 6W	England		
					M. A. D. OlG
					Ms. Anna B. O'Connor,
					18 Greenmount Close,
					Dublin 6w,
					D6WTW29
					Ms. Carla Cametto,
					17 Greenmount Close,
					Dublin 6w,
					, ,
					D6WDT21

## **Lands Being Temporarily Acquired**

Number on	Quantity,	Description, and situation of land	Owners or Reputed Owners	Lessees or Reputed Lessees	Occupiers
map					
deposited at					
NTA					
1018(2).2d	Area (Ha):	0.00953			The Occupier,
(cont'd)	Area (m2):	95.3			1 Greenmount Close,
	Description:	House Garden			Dublin 6w,
	County:	Dublin			D6WK640
	Address:	Footpath to front of Greenmount			
		Close, Dublin 6W			
					The Occupier,
					10 Greenmount Close,
					Dublin 6w,
					D6WN886
					The Occupier,
					11 Greenmount Close,
					Dublin 6w,
					D6WXK60

## **Lands Being Temporarily Acquired**

Number on	Quantity,	Description, and situation of land	Owners or Reputed Owners	<b>Lessees or Reputed Lessees</b>	Occupiers
map					
deposited at					
NTA					
1018(2).2d	Area (Ha):	0.00953			The Occupier,
(cont'd)	Area (m2):	95.3			12 Greenmount Close,
	Description:	House Garden			Dublin 6w,
	County:	Dublin			D6WTV00
	Address:	Footpath to front of Greenmount			
		Close, Dublin 6W			
					The Occupier,
					13 Greenmount Close,
					Dublin 6w,
					D6WC932
					The Occupier,
					14 Greenmount Close,
					Dublin 6w,
					D6WAP59
					DOWAL 39

## **Lands Being Temporarily Acquired**

Number on	Quantity,	Description, and situation of land	Owners or Reputed Owners	Lessees or Reputed Lessees	Occupiers
map					
deposited at					
NTA					
1018(2).2d	Area (Ha):	0.00953			The Occupier,
(cont'd)	Area (m2):	95.3			15 Greenmount Close,
	Description:	House Garden			Dublin 6w,
	County:	Dublin			D6WA338
	Address:	Footpath to front of Greenmount			
		Close, Dublin 6W			
					The Occupier,
					16 Greenmount Close,
					Dublin 6w,
					D6WPT91
					The Occupier,
					19 Greenmount Close,
					Dublin 6w,
					D6WNR74

## **Lands Being Temporarily Acquired**

Number on	Quantity,	Description, and situation of land	Owners or Reputed Owners	Lessees or Reputed Lessees	Occupiers
map					
deposited at					
NTA					
1018(2).2d	Area (Ha):	0.00953			The Occupier,
(cont'd)	Area (m2):	95.3			2 Greenmount Close,
	Description:	House Garden			Dublin 6w,
	County:	Dublin			D6WPP26
	Address:	Footpath to front of Greenmount			
		Close, Dublin 6W			
					The Occupier,
					20 Greenmount Close,
					Dublin 6w,
					D6WPK54
					The Occupier,
					22 Greenmount Close,
					Dublin 6w,
					D6WP440

## **Lands Being Temporarily Acquired**

0.00953 95.3 House Garden Dublin Footpath to front of Greenmount Close, Dublin 6W		The Occupier, 23 Greenmount Close, Dublin 6w, D6WX097
95.3 House Garden Dublin Footpath to front of Greenmount		23 Greenmount Close, Dublin 6w,
95.3 House Garden Dublin Footpath to front of Greenmount		23 Greenmount Close, Dublin 6w,
95.3 House Garden Dublin Footpath to front of Greenmount		23 Greenmount Close, Dublin 6w,
House Garden Dublin Footpath to front of Greenmount		Dublin 6w,
Dublin Footpath to front of Greenmount		,
Footpath to front of Greenmount		D6WX097
-		
Close, Dublin 6W		1
		The Occupier,
		24 Greenmount Close,
		Dublin 6w,
		D6WXK84
		The Occupier,
		25 Greenmount Close,
		Dublin 6w,
		D6WHW58

## **Lands Being Temporarily Acquired**

Area (Ha):				
Araa (Ha):			1	
Агод (Ца):				
Aron (Ha).				
Alea (IIa).	0.00953			The Occupier,
Area (m2):	95.3			26 Greenmount Close,
Description:	House Garden			Dublin 6w,
County:	Dublin			D6WKH66
Address:	Footpath to front of Greenmount			
	Close, Dublin 6W			
				The Occupier,
				27 Greenmount Close,
				Dublin 6w,
				D6WTD68
				The Occupier,
				3 Greenmount Close,
				Dublin 6w,
				D6WN261
C	Description: County:	Description: House Garden County: Dublin Address: Footpath to front of Greenmount	Description: House Garden County: Dublin Address: Footpath to front of Greenmount	Description: House Garden County: Dublin Address: Footpath to front of Greenmount

## **Lands Being Temporarily Acquired**

Number on	Quantity,	Description, and situation of land	Owners or Reputed Owners	Lessees or Reputed Lessees	Occupiers
map					
deposited at					
NTA					
1018(2).2d	Area (Ha):	0.00953			The Occupier,
(cont'd)	Area (m2):	95.3			4 Greenmount Close,
	Description:	House Garden			Dublin 6w,
	County:	Dublin			D6WT990
	Address:	Footpath to front of Greenmount			
		Close, Dublin 6W			
					The Occupier,
					5 Greenmount Close,
					Dublin 6w,
					D6WRY67
					The Occupier,
					6 Greenmount Close,
					Dublin 6w,
					D6WY019

## **Lands Being Temporarily Acquired**

Number on	Quantity,	Description, and situation of land	Owners or Reputed Owners	Lessees or Reputed Lessees	Occupiers
map					
deposited at					
NTA					
1018(2).2d	Area (Ha):	0.00953			The Occupier,
(cont'd)	Area (m2):	95.3			7 Greenmount Close,
	Description:	House Garden			Dublin 6w,
	County:	Dublin			D6WFX96
	Address:	Footpath to front of Greenmount			
		Close, Dublin 6W			
					The Occupier,
					8 Greenmount Close,
					Dublin 6w,
					D6WX510
					The Occupier,
					9 Greenmount Close,
					Dublin 6w,
					D6WYR84

# **Lands Being Temporarily Acquired**

Number on	Quantity,	Description, and situation of land	Owners or Reputed Owners	Lessees or Reputed Lessees	Occupiers
map					
deposited at					
NTA		L o oog#a			
1019(3).2a	Area (Ha):	0.00252	Theresa Kennedy,		The Trustees of the
	Area (m2):	25.2	Sisters of Charity Caritas,		Congregation of the Religious
	Description:	Access Road	Saint Mary's,		Sisters of Charity,
	County:	Dublin	15 Gilford Road,		Saint Mary's,
	Address:	Entrance to Our Ladys Hospice,	<del>Dublin 4,</del>		15 Gilford Road,
		Harolds Cross Road, Dublin 6W,	<del>D04 X337</del>		Sandymount
		D6W RY72			Dublin 4,
					D04 X337
			Una Mary O'Neill,		
			Sisters Of Charity Caritas,		
			Saint Mary's,		
			15 Gilford Road,		
			<del>Dublin 4,</del>		
			<del>D04 X337</del>		

## **Lands Being Temporarily Acquired**

Number on	Quantity,	Description, and situation of land	Owners or Reputed Owners	<b>Lessees or Reputed Lessees</b>	Occupiers
map deposited at NTA					
I	Area (Ha): Area (m2): Description: County: Address:	0.00252 25.2 Access Road Dublin Entrance to Our Ladys Hospice, Harolds Cross Road, Dublin 6W, D6W RY72	Our Ladys Hospice & Care Services (Our Ladys Hospice Ltd.), Our Lady's Hospice, Harold's Cross Road, Dublin 6W, D6W RY72	Age Action Ireland Ltd., 30/31 Camden Street Lower, Dublin 2, D02EC96	Anne O'Flaherty, 28 Greenmount Close, Dublin 6W, D6WKV12  Electricity Supply Board, ESB Head Office, 27 Fitzwilliam Street Lower Dublin 2, D02KT92  Ervia, Colvill House, 24-26 Talbot Street, Dublin 1, D01NP86

## **Lands Being Temporarily Acquired**

Number on	Quantity,	Description, and situation of land	Owners or Reputed Owners	Lessees or Reputed Lessees	Occupiers
map deposited at NTA					
1019(3).2a (cont'd)	Area (Ha): Area (m2): Description: County: Address:	0.00252 25.2 Access Road Dublin Entrance to Our Ladys Hospice, Harolds Cross Road, Dublin 6W, D6W RY72			Focus Housing Association CLG, 9-12 High Street, Dublin 8, D08 E1W0  Glen Zhang, 21 Greenmount Close, Churchtown, Dublin 6W, D6WKF21  Li Zhang, 21 Greenmount Close, Harold's Cross Road, Dublin 6W, D6WKF21

## **Lands Being Temporarily Acquired**

Number on	Quantity,	Quantity, Description, and situation of land	Owners or Reputed Owners	Lessees or Reputed Lessees	Occupiers
map					
deposited at					
NTA					
1019(3).2a	Area (Ha):	0.00252			Ms. Anna B. O'Connor,
(cont'd)	Area (m2):	25.2			18 Greenmount Close,
	Description:	Access Road			Dublin 6w,
	County:	Dublin			D6WTW29
	Address:	Entrance to Our Ladys Hospice,			
		Harolds Cross Road, Dublin 6W,			
		D6W RY72			
					Ms. Carla Cametto,
					17 Greenmount Close,
					Dublin 6w,
					D6WDT21
					Person or Persons Unknown

## **Lands Being Temporarily Acquired**

Number on	Quantity,	Quantity, Description, and situation of land	Owners or Reputed Owners	Lessees or Reputed Lessees	Occupiers
map					
deposited at					
NTA					
1019(3).2a	Area (Ha):	0.00252			The Occupier,
(cont'd)	Area (m2):	25.2			1 Greenmount Close,
	Description:	Access Road			Dublin 6w,
	County:	Dublin			D6WK640
	Address:	Entrance to Our Ladys Hospice,			
		Harolds Cross Road, Dublin 6W,			
		D6W RY72			
					The Occupier,
					10 Greenmount Close,
					Dublin 6w,
					D6WN886
					20111000
					The Occupier,
					11 Greenmount Close,
					Dublin 6w,
					D6WXK60

## **Lands Being Temporarily Acquired**

Number on	Quantity,	Description, and situation of land	Owners or Reputed Owners	<b>Lessees or Reputed Lessees</b>	Occupiers
map					
deposited at					
NTA		L			
1019(3).2a	Area (Ha):	0.00252			The Occupier,
(cont'd)	Area (m2):	25.2			12 Greenmount Close,
	Description:	Access Road			Dublin 6w,
	County:	Dublin			D6WTV00
	Address:	Entrance to Our Ladys Hospice,			
		Harolds Cross Road, Dublin 6W,			
		D6W RY72			
		20,111,2			
					The Occupier,
					13 Greenmount Close,
					Dublin 6w,
					D6WC932
					D0 W C732
					The Occupier,
					14 Greenmount Close,
					Dublin 6w,
					· ·
					D6WAP59

## **Lands Being Temporarily Acquired**

Number on	Quantity, Description, and situation of land		Owners or Reputed Owners	Lessees or Reputed Lessees	Occupiers
map					
deposited at					
NTA	A (II.s.).	0.00252			The Occurries
1019(3).2a	Area (Ha):	0.00252			The Occupier,
(cont'd)	Area (m2):	25.2			15 Greenmount Close,
	Description:	Access Road			Dublin 6w,
	County:	Dublin			D6WA338
	Address:	Entrance to Our Ladys Hospice,			
		Harolds Cross Road, Dublin 6W,			
		D6W RY72			
		20111172			
					The Occupier,
					16 Greenmount Close,
					Dublin 6w,
					D6WPT91
					DOWEIZI
					The Occupier,
					19 Greenmount Close,
					· ·
					Dublin 6w,
					D6WNR74

## **Lands Being Temporarily Acquired**

Number on	Quantity, Description, and situation of land Owners or Reputed Owners		Lessees or Reputed Lessees	Occupiers	
map					
deposited at					
NTA					
1019(3).2a	Area (Ha):	0.00252			The Occupier,
(cont'd)	Area (m2):	25.2			2 Greenmount Close,
	Description:	Access Road			Dublin 6w,
	County:	Dublin			D6WPP26
	Address:	Entrance to Our Ladys Hospice,			
		Harolds Cross Road, Dublin 6W,			
		D6W RY72			
		20W R172			
					The Occupier,
					20 Greenmount Close,
					Dublin 6w,
					D6WPK54
					DOWI KS4
					The Occupier,
					22 Greenmount Close,
					Dublin 6w,
					· ·
					D6WP440

## **Lands Being Temporarily Acquired**

Number on	Quantity,	y, Description, and situation of land Owners or Reputed Owners	Lessees or Reputed Lessees	Occupiers	
map					
deposited at					
NTA					
1019(3).2a	Area (Ha):	0.00252			The Occupier,
(cont'd)	Area (m2):	25.2			23 Greenmount Close,
	Description:	Access Road			Dublin 6w,
	County:	Dublin			D6WX097
	Address:	Entrance to Our Ladys Hospice,			
		Harolds Cross Road, Dublin 6W,			
		D6W RY72			
		20W R1/2			
					The Occupier,
					24 Greenmount Close,
					Dublin 6w,
					D6WXK84
					DOWAROT
					The Occupier,
					25 Greenmount Close,
					Dublin 6w,
					D6WHW58

## **Lands Being Temporarily Acquired**

Number on	Quantity,	Quantity, Description, and situation of land	Owners or Reputed Owners	Lessees or Reputed Lessees	Occupiers
map					
deposited at					
NTA					
1019(3).2a	Area (Ha):	0.00252			The Occupier,
(cont'd)	Area (m2):	25.2			26 Greenmount Close,
	Description:	Access Road			Dublin 6w,
	County:	Dublin			D6WKH66
	Address:	Entrance to Our Ladys Hospice,			
		Harolds Cross Road, Dublin 6W,			
		D6W RY72			
					The Occupier,
					27 Greenmount Close,
					Dublin 6w,
					D6WTD68
					B0 11 1 B 00
					The Occupier,
					3 Greenmount Close,
					Dublin 6w,
					D6WN261

## **Lands Being Temporarily Acquired**

Number on	Quantity,	Description, and situation of land	Owners or Reputed Owners	<b>Lessees or Reputed Lessees</b>	Occupiers
map deposited at					
NTA					
1019(3).2a	Area (Ha):	0.00252			The Occupier,
(cont'd)	Area (m2):	25.2			4 Greenmount Close,
	Description:	Access Road			Dublin 6w,
	County:	Dublin			D6WT990
	Address:	Entrance to Our Ladys Hospice,			
		Harolds Cross Road, Dublin 6W,			
		D6W RY72			
					The Occupier,
					5 Greenmount Close,
					Dublin 6w,
					D6WRY67
					The Occupier,
					6 Greenmount Close,
					Dublin 6w,
					D6WY019

# **Lands Being Temporarily Acquired**

Area (m2): Description: County:	0.00252 25.2 Access Road Dublin Entrance to Our Ladys Hospice,		The Occupier, 7 Greenmount Close, Dublin 6w,
Area (m2): Description: County:	25.2 Access Road Dublin		7 Greenmount Close,
Area (m2): Description: County:	25.2 Access Road Dublin		7 Greenmount Close,
Area (m2): Description: County:	25.2 Access Road Dublin		7 Greenmount Close,
Description:	Access Road Dublin		
County:	Dublin		Dublin 6w,
-			
Address:	Entrance to Our Ladve Hospice		D6WFX96
	Endance to Our Ladys Hospite,		
	Harolds Cross Road, Dublin 6W,		
	D6W RY72		
			The Occupier,
			8 Greenmount Close,
			Dublin 6w,
			D6WX510
			The Occupier,
			9 Greenmount Close,
			Dublin 6w,
			D6WYR84

## **Lands Being Temporarily Acquired**

Number on	1	Description, and situation of land	Owners or Reputed Owners	Lessees or Reputed Lessees	Occupiers
map		• /	•	_	•
deposited at					
NTA					
1019(4).2f	Area (Ha): Area (m2): Description: County: Address:	0.00333 33.3 Recreational Dublin Entrance to Our Ladys Hospice, Harolds Cross Road, Dublin 6W, D6W RY72	Our Ladys Hospice & Care Services (Our Ladys Hospice Ltd.), Our Lady's Hospice, Harold's Cross Road, Dublin 6W, D6W RY72	Age Action Ireland Ltd., 30/31 Camden Street Lower, Dublin 2, D02EC96	Anne O'Flaherty, 28 Greenmount Close, Dublin 6W, D6WKV12
			Theresa Kennedy, Sisters of Charity Caritas, Saint Mary's, 15 Gilford Road, Dublin 4, D04 X337  Una Mary O'Neill, Sisters Of Charity Caritas, Saint Mary's, 15 Gilford Road, Dublin 4,		Electricity Supply Board, ESB Head Office, 27 Fitzwilliam Street Lower, Dublin 2, D02KT92  Ervia, Colvill House, 24-26 Talbot Street, Dublin 1, D01NP86
			15 Gilford Road,		Dublin 1,

## **Lands Being Temporarily Acquired**

Number on	Quantity, I	Description, and situation of land	Owners or Reputed Owners	<b>Lessees or Reputed Lessees</b>	Occupiers
map deposited at NTA				-	-
1019(4).2f An (cont'd) An De Co	Area (Ha): Area (m2): Description: County: Address:	0.00333 33.3 Recreational Dublin Entrance to Our Ladys Hospice, Harolds Cross Road, Dublin 6W, D6W RY72			Focus Housing Association CLG, 9-12 High Street, Dublin 8, D08 E1W0  Glen Zhang, 21 Greenmount Close, Churchtown, Dublin 6W, D6WKF21  Li Zhang, 21 Greenmount Close, Harold's Cross Road, Dublin 6W, D6WKF21

## **Lands Being Temporarily Acquired**

Number on	Quantity,	Description, and situation of land	Owners or Reputed Owners	Lessees or Reputed Lessees	Occupiers
map					
deposited at					
NTA					
1019(4).2f	Area (Ha):	0.00333			Ms. Anna B. O'Connor,
(cont'd)	Area (m2):	33.3			18 Greenmount Close,
	Description:	Recreational			Dublin 6w,
	County:	Dublin			D6WTW29
	Address:	Entrance to Our Ladys Hospice,			
		Harolds Cross Road, Dublin 6W,			
		D6W RY72			
					Ms. Carla Cametto,
					17 Greenmount Close,
					Dublin 6w,
					D6WDT21
					Person or Persons Unknown

## **Lands Being Temporarily Acquired**

Number on	Quantity,	Description, and situation of land	Owners or Reputed Owners	Lessees or Reputed Lessees	Occupiers
map deposited at NTA					
1019(4).2f (cont'd)	Area (Ha): Area (m2):	0.00333			The Occupier, 1 Greenmount Close,
,	Description: County: Address:	Recreational Dublin Entrance to Our Ladys Hospice, Harolds Cross Road, Dublin 6W, D6W RY72			Dublin 6w, D6WK640
					The Occupier, 10 Greenmount Close, Dublin 6w, D6WN886
					The Occupier, 11 Greenmount Close, Dublin 6w, D6WXK60

## **Lands Being Temporarily Acquired**

Area (Ha):	0.00333			The Occupier,
Area (m2):	33.3			12 Greenmount Close,
Description:	Recreational			Dublin 6w,
County:	Dublin			D6WTV00
Address:	Entrance to Our Ladys Hospice,			
	Harolds Cross Road, Dublin 6W,			
	D6W RY72			
				The Occupier,
				13 Greenmount Close,
				Dublin 6w,
				D6WC932
				The Occupier,
				14 Greenmount Close,
				Dublin 6w,
				D6WAP59
A O	rea (m2): escription: ounty:	rea (m2): escription: ounty: ddress:  33.3  Recreational Dublin  Entrance to Our Ladys Hospice, Harolds Cross Road, Dublin 6W,	rea (m2): escription: ounty: Dublin Dublin Entrance to Our Ladys Hospice, Harolds Cross Road, Dublin 6W,	rea (m2): escription: ounty: ddress:  Becreational Dublin Entrance to Our Ladys Hospice, Harolds Cross Road, Dublin 6W,

## **Lands Being Temporarily Acquired**

Quantity,	Description, and situation of land	Owners or Reputed Owners	<b>Lessees or Reputed Lessees</b>	Occupiers
Area (Ha):	0.00333			The Occupier,
Area (m2):	33.3			15 Greenmount Close,
Description:	Recreational			Dublin 6w,
County:	Dublin			D6WA338
Address:	Entrance to Our Ladys Hospice,			
	Harolds Cross Road, Dublin 6W,			
	D6W RY72			
				The Occupier,
				16 Greenmount Close,
				Dublin 6w,
				D6WPT91
				The Occupier,
				19 Greenmount Close,
				Dublin 6w,
				D6WNR74
	Area (Ha): Area (m2): Description: County:	Area (m2): Description: County: Address:  Becreational Dublin Entrance to Our Ladys Hospice, Harolds Cross Road, Dublin 6W,	Area (Ha):  Area (m2):  Description:  County:  Address:  Entrance to Our Ladys Hospice, Harolds Cross Road, Dublin 6W,	Area (Ha):  Area (m2):  Description:  County:  Address:  Entrance to Our Ladys Hospice, Harolds Cross Road, Dublin 6W,

## **Lands Being Temporarily Acquired**

Number on	Quantity,	Description, and situation of land	Owners or Reputed Owners	<b>Lessees or Reputed Lessees</b>	Occupiers
map					
deposited at					
NTA					
1019(4).2f	Area (Ha):	0.00333			The Occupier,
(cont'd)	Area (m2):	33.3			2 Greenmount Close,
	Description:	Recreational			Dublin 6w,
	County:	Dublin			D6WPP26
	Address:	Entrance to Our Ladys Hospice,			
		Harolds Cross Road, Dublin 6W,			
		D6W RY72			
					The Occupier,
					20 Greenmount Close,
					Dublin 6w,
					D6WPK54
					The Occupier,
					*
					22 Greenmount Close,
					Dublin 6w,
					D6WP440

## **Lands Being Temporarily Acquired**

Number on	Quantity,	Description, and situation of land	Owners or Reputed Owners	<b>Lessees or Reputed Lessees</b>	Occupiers
map deposited at NTA					
1019(4).2f	Area (Ha):	0.00333			The Occupier,
(cont'd)	Area (m2):	33.3			23 Greenmount Close,
	Description:	Recreational			Dublin 6w,
	County:	Dublin			D6WX097
	Address:	Entrance to Our Ladys Hospice,			
		Harolds Cross Road, Dublin 6W,			
		D6W RY72			
					The Occupier,
					24 Greenmount Close,
					Dublin 6w,
					D6WXK84
					The Occupier,
					25 Greenmount Close,
					Dublin 6w,
					D6WHW58

## **Lands Being Temporarily Acquired**

	Quantity,	Description, and situation of land	Owners or Reputed Owners	Lessees or Reputed Lessees	Occupiers
map					
deposited at					
<b>NTA</b> 1019(4).2f	Area (Ha):	0.00333			The Occupier,
	, ,				•
cont'd)	Area (m2):	33.3			26 Greenmount Close,
	Description:	Recreational			Dublin 6w,
	County:	Dublin			D6WKH66
	Address:	Entrance to Our Ladys Hospice,			
		Harolds Cross Road, Dublin 6W,			
		D6W RY72			
					The Occupier,
					27 Greenmount Close,
					Dublin 6w,
					D6WTD68
					D0W1D00
					The Occupier,
					3 Greenmount Close,
					Dublin 6w,
					D6WN261

## **Lands Being Temporarily Acquired**

Number on	Quantity,	Description, and situation of land	Owners or Reputed Owners	Lessees or Reputed Lessees	Occupiers
map deposited at NTA					
1019(4).2f (cont'd)	Area (Ha): Area (m2): Description: County: Address:	0.00333 33.3 Recreational Dublin Entrance to Our Ladys Hospice, Harolds Cross Road, Dublin 6W, D6W RY72			The Occupier, 4 Greenmount Close, Dublin 6w, D6WT990
					The Occupier, 5 Greenmount Close, Dublin 6w, D6WRY67  The Occupier, 6 Greenmount Close, Dublin 6w, D6WY019

## **Lands Being Temporarily Acquired**

Number on	Quantity,	Description, and situation of land	Owners or Reputed Owners	<b>Lessees or Reputed Lessees</b>	Occupiers
map deposited at NTA					
1019(4).2f (cont'd)	Area (Ha): Area (m2): Description: County: Address:	0.00333 33.3 Recreational Dublin Entrance to Our Ladys Hospice, Harolds Cross Road, Dublin 6W, D6W RY72			The Occupier, 7 Greenmount Close, Dublin 6w, D6WFX96
		DOW R1/2			The Occupier, 8 Greenmount Close, Dublin 6w, D6WX510  The Occupier, 9 Greenmount Close, Dublin 6w, D6WYR84

# **Lands Being Temporarily Acquired**

Number on	Quantity,	Description, and situation of land	Owners or Reputed Owners	Lessees or Reputed Lessees	Occupiers
map					
deposited at					
NTA					
1021(4).2c	Area (Ha):	0.02485	Mr. Barra Gordan,	None	Owner(s)
	Area (m2):	248.5	32A Clanbrassil Street Upper,		
	Description:	Commercial	Dublin 8		
	County:	Dublin			
	Address:	Gordon's Fuel Depot & 32A			
		Clanbrassil Street Upper, Dublin 8			
			The Estate of Major Hume		Eircom Limited,
			Grogan,		Eir Network Management
			c/o Alice Krabbe,		Centre,
			Executrix,		2022 Bianconi Avenue,
			5 Portway Road,		Citywest Business Campus,
			Stone,		Dublin 24,
			Aylesbury Buckinghamshire,		D24HX03
			England HP178RP		
			The Estate of Major Hume		Electricity Supply Board,
			Grogan,		ESB Head Office,
			c/o O'Doherty,		27 Fitzwilliam Street Lower,
			Warren & Associates,		Dublin 2,
			Melrose,		D02KT92
			2 Charlotte Row,		
			Gorey,		
			Wexford Y25K6R2		

#### **Lands Being Temporarily Acquired**

Number on	Quantity,	Description, and situation of land	Owners or Reputed Owners	Lessees or Reputed Lessees	Occupiers
map deposited at NTA					
1021(4).2c	Area (Ha):	0.02485	Waterways Ireland,		Gordon's Fuels,
(cont'd)	Area (m2):	248.5	2 Sligo Road,		Clanbrassil Street Upper,
	Description:	Commercial	Enniskillen,		Dublin 8,
	County:	Dublin	Co. Fermanagh,		D08R6TR
	Address:	Gordon's Fuel Depot & 32A	BT747JY		
		Clanbrassil Street Upper, Dublin 8			
					Mr. Barra Gordan, 32A Clanbrassil Street Upper, Dublin 8
1021(5).2d	Area (Ha):	0.02140	Mr. Barra Gordan,	None	Owner(s)
	Area (m2):	214.0	32A Clanbrassil Street Upper,		
	Description:	House Garden	Dublin 8		
	County:	Dublin			
	Address:	Gordon's Fuel Depot & 32A			
		Clanbrassil Street Upper, Dublin 8			

#### **Lands Being Temporarily Acquired**

Number on	Quantity,	Description, and situation of land	Owners or Reputed Owners	Lessees or Reputed Lessees	Occupiers
map					
deposited at					
NTA					
1021(5).2d	Area (Ha):	0.02140	The Estate of Major Hume		Eircom Limited,
(cont'd)	Area (m2):	214.0	Grogan,		Eir Network Management
	Description:	House Garden	c/o Alice Krabbe,		Centre,
	County:	Dublin	Executrix,		2022 Bianconi Avenue,
	Address:	Gordon's Fuel Depot & 32A	5 Portway Road,		Citywest Business Campus,
		Clanbrassil Street Upper, Dublin 8	Stone,		Dublin 24,
			Aylesbury Buckinghamshire,		D24HX03
			England HP178RP		
			The Estate of Major Hume		Electricity Supply Board,
			Grogan,		ESB Head Office,
			c/o O'Doherty,		27 Fitzwilliam Street Lower,
			Warren & Associates,		Dublin 2,
			Melrose,		D02KT92
			2 Charlotte Row,		
			Gorey,		
			Wexford Y25K6R2		
			Waterways Ireland,		Gordon's Fuels,
			2 Sligo Road,		Clanbrassil Street Upper,
			Enniskillen,		Dublin 8,
			Co. Fermanagh,		D08R6TR
			BT747JY		

#### **Lands Being Temporarily Acquired**

Number on map deposited at	Quantity	, Description, and situation of land	Owners or Reputed Owners	Lessees or Reputed Lessees	Occupiers
NTA 1021(5).2d	Area (Ha):	0.02140			Mr. Barra Gordan,
(cont'd)	Area (m2): Description: County: Address:	214.0 House Garden Dublin Gordon's Fuel Depot & 32A Clanbrassil Street Upper, Dublin 8			32A Clanbrassil Street Upper, Dublin 8
1021(6).2z	Area (Ha): Area (m2): Description: County: Address:	0.00162 16.2 Airspace Dublin Gordon's Fuel Depot & 32A Clanbrassil Street Upper, Dublin 8 Temporary acquisition of airspace from a level of 20.5m above Ordnance Datum Malin Head and above. Shown as hatched area on deposit map.	Mr. Barra Gordan, 32A Clanbrassil Street Upper, Dublin 8	None	Owner(s)
			The Estate of Major Hume Grogan, c/o Alice Krabbe, Executrix, 5 Portway Road, Stone, Aylesbury Buckinghamshire, England HP178RP		Eircom Limited, Eir Network Management Centre, 2022 Bianconi Avenue, Citywest Business Campus, Dublin 24, D24HX03

#### **Lands Being Temporarily Acquired**

Number on	Quantity,	Description, and situation of land	Owners or Reputed Owners	Lessees or Reputed Lessees	Occupiers
map deposited at NTA					
1021(6).2z (cont'd)	Area (Ha): Area (m2): Description: County: Address:	0.00162 16.2 Airspace Dublin Gordon's Fuel Depot & 32A Clanbrassil Street Upper, Dublin 8 Temporary acquisition of airspace from a level of 20.5m above Ordnance Datum Malin Head and above. Shown as hatched area on deposit map.	The Estate of Major Hume Grogan, c/o O'Doherty, Warren & Associates, Melrose, 2 Charlotte Row, Gorey, Wexford Y25K6R2		Electricity Supply Board, ESB Head Office, 27 Fitzwilliam Street Lower, Dublin 2, D02KT92
			Waterways Ireland, 2 Sligo Road, Enniskillen, Co. Fermanagh, BT747JY		Gordon's Fuels, Clanbrassil Street Upper, Dublin 8, D08R6TR  Mr. Barra Gordan, 32A Clanbrassil Street Upper, Dublin 8

#### **Lands Being Temporarily Acquired**

Number on	1	Description, and situation of land	Owners or Reputed Owners	Lessees or Reputed Lessees	Occupiers
map deposited at	,	•			
NTA 1023(2).2c	Area (Ha): Area (m2): Description: County: Address:	0.00619 61.9 Commercial Dublin Green area at Harmsworth Greenmount Office Park, Harold's Cross Road, Dublin 6W	Harmsworth Limited, Unit F4, Maynooth Business Campus, Maynooth, Co. Kildare, W23X7Y5  The Estate of Major Hume Grogan, c/o Alice Krabbe, Executrix, 5 Portway Road, Stone, Aylesbury Buckinghamshire, England HP178RP  The Estate of Major Hume Grogan, c/o O'Doherty, Warren & Associates, Melrose, 2 Charlotte Row, Gorey,	None	Achilles Procurement Services, 1 Harmsworth, Greenmount Office Park, Harold's Cross Road, Dublin 6W, D6WTF84  Aid Link, 34 Greenmount Office Park, Harold's Cross Road, Dublin 6W, D6WCX81  BKM Accountants Limited, 33 Greenmount Office Park, Harold's Cross Road, Dublin 6W, D6WP267
			Wexford Y25K6R2		

#### **Lands Being Temporarily Acquired**

Number on		Description, and situation of land	Owners or Reputed Owners	Lessees or Reputed Lessees	Occupiers
map					
deposited at NTA					
1023(2).2c	Area (Ha):	0.00619			Cluas Centre Limited,
(cont'd)	Area (m2):	61.9			31/32 Greenmount Office
	Description:	Commercial			Park,
	County:	Dublin			Harold's Cross Road,
	Address:	Green area at Harmsworth			Dublin 6w,
		Greenmount Office Park, Harold's			D6WP289
		Cross Road, Dublin 6W			
					Forum On Public
					Procurement In Ireland,
					Harmsworth,
					Greenmount Office Park,
					Harold's Cross Road,
					Dublin 6W,
					D6WTF84
					Gorman Quigley & Penrose,
					31/32 Greenmount Office
					Park,
					Harold's Cross Road,
					Dublin 6W,
					D6WP289

#### **Lands Being Temporarily Acquired**

Number on		Description, and situation of land	Owners or Reputed Owners	Lessees or Reputed Lessees	Occupiers
map deposited at NTA					
1023(2).2c	Area (Ha):	0.00619			Greenville Procurement
(cont'd)	Area (m2):	61.9			Partners Limited,
	Description:	Commercial			Harmsworth,
	County:	Dublin			Greenmount Office Park,
	Address:	Green area at Harmsworth			Harold's Cross Road,
		Greenmount Office Park, Harold's			Dublin 6W,
		Cross Road, Dublin 6W			D6WTF84
					Hanlon Kilty & Co., 33 Greenmount Office Park, Harold's Cross Road, Dublin 6W, D6WP267  L.M.C. Consulting Engineers, 33 Greenmount Office Park, Harold's Cross Road, Dublin 6W, D6WP267

#### **Lands Being Temporarily Acquired**

Number on map deposited at	Quantity,	Description, and situation of land	Owners or Reputed Owners	Lessees or Reputed Lessees	Occupiers
NTA					
1023(2).2c (cont'd)	Area (Ha): Area (m2): Description: County: Address:	0.00619 61.9 Commercial Dublin Green area at Harmsworth Greenmount Office Park, Harold's Cross Road, Dublin 6W			McDonald & Associates, 34 Greenmount Office Park, Harold's Cross Road, Dublin 6W, D6WCX81
					Moondance Productions Limited, 33 Greenmount Office Park, Harold's Cross Road, Dublin 6W, D6WP267  O'Donnell & Associates, 34 Greenmount Office Park, Harold's Cross Road, Dublin 6W, D6WCX81

#### **Lands Being Temporarily Acquired**

Number on	Quantity,	Description, and situation of land	Owners or Reputed Owners	Lessees or Reputed Lessees	Occupiers
map deposited at NTA					
1023(2).2c	Area (Ha):	0.00619			The Irish Kennel Club CLG,
(cont'd)	Area (m2):	61.9			c/o Karen Murphy,
	Description:	Commercial			Fottrell House,
	County:	Dublin			Greenmount Office Park,
	Address:	Green area at Harmsworth			Harolds Cross Road,
		Greenmount Office Park, Harold's			Dublin 6W,
		Cross Road, Dublin 6W			D6W PF76
1024(2).2g	Area (Ha):	0.05942	Waterways Ireland,	None	Owner(s)
	Area (m2):	594.2	2 Sligo Road,		
	Description:	Riverbed	Enniskillen,		
	County:	Dublin	Co. Fermanagh,		
	Address:	Grand Canal River at Emmet Bridge,	BT747JY		
		Dublin 8			
					Eircom Limited,
					Eir Network Management
					Centre,
					2022 Bianconi Avenue,
					Citywest Business Campus,
					Dublin 24,
					D24HX03
					· · · · · · · · · · · · · · · · · · ·

#### **Lands Being Temporarily Acquired**

Number on	Quantity	, Description, and situation of land	Owners or Reputed Owners	Lessees or Reputed Lessees	Occupiers
map deposited at NTA					
1024(2).2g (cont'd)	Area (Ha): Area (m2): Description: County: Address:	0.05942 594.2 Riverbed Dublin Grand Canal River at Emmet Bridge, Dublin 8			Electricity Supply Board, ESB Head Office, 27 Fitzwilliam Street Lower, Dublin 2, D02KT92
1024(3).2z	Area (Ha): Area (m2): Description: County: Address:	0.00251 25.1 Airspace Dublin Grand Canal River at Emmet Bridge, Dublin 8 Temporary acquisition of airspace from a level of 20.5m above Ordnance Datum Malin Head and above. Shown as hatched area on deposit map.	Waterways Ireland, 2 Sligo Road, Enniskillen, Co. Fermanagh, BT747JY	None	Owner(s)  Eircom Limited, Eir Network Management Centre, 2022 Bianconi Avenue, Citywest Business Campus, Dublin 24, D24HX03

#### **Lands Being Temporarily Acquired**

Number on map deposited at NTA	Quantity	, Description, and situation of land	Owners or Reputed Owners	Lessees or Reputed Lessees	Occupiers
1024(3).2z (cont'd)	Area (Ha): Area (m2): Description: County: Address:	0.00251 25.1 Airspace Dublin Grand Canal River at Emmet Bridge, Dublin 8 Temporary acquisition of airspace from a level of 20.5m above Ordnance Datum Malin Head and above. Shown as hatched area on deposit map.			Electricity Supply Board, ESB Head Office, 27 Fitzwilliam Street Lower, Dublin 2, D02KT92
1024(5).2g	Area (Ha): Area (m2): Description: County: Address:	0.05596 559.6 Riverbed Dublin Grand Canal River at Emmet Bridge, Dublin 8	Waterways Ireland, 2 Sligo Road, Enniskillen, Co. Fermanagh, BT747JY	None	Eircom Limited, Eir Network Management Centre, 2022 Bianconi Avenue, Citywest Business Campus, Dublin 24, D24HX03

#### **Lands Being Temporarily Acquired**

Number on		, Description, and situation of land	Owners or Reputed Owners	Lessees or Reputed Lessees	Occupiers
map deposited at NTA			•	-	-
1024(5).2g (cont'd)	Area (Ha): Area (m2): Description: County: Address:	0.05596 559.6 Riverbed Dublin Grand Canal River at Emmet Bridge, Dublin 8			Electricity Supply Board, ESB Head Office, 27 Fitzwilliam Street Lower, Dublin 2, D02KT92
1024(6).2z	Area (Ha): Area (m2): Description: County: Address:	0.00471 47.1 Airspace Dublin Grand Canal River at Emmet Bridge, Dublin 8 Temporary acquisition of airspace from a level of 20.5m above Ordnance Datum Malin Head and above. Shown as hatched area on deposit map.	Waterways Ireland, 2 Sligo Road, Enniskillen, Co. Fermanagh, BT747JY	None	Owner(s)  Eircom Limited, Eir Network Management Centre, 2022 Bianconi Avenue, Citywest Business Campus, Dublin 24, D24HX03

#### **Lands Being Temporarily Acquired**

Number on	Quantity	, Description, and situation of land	Owners or Reputed Owners	Lessees or Reputed Lessees	Occupiers
map deposited at NTA					
1024(6).2z (cont'd)	Area (Ha): Area (m2): Description: County: Address:	0.00471 47.1 Airspace Dublin Grand Canal River at Emmet Bridge, Dublin 8 Temporary acquisition of airspace from a level of 20.5m above Ordnance Datum Malin Head and above. Shown as hatched area on deposit map.			Electricity Supply Board, ESB Head Office, 27 Fitzwilliam Street Lower, Dublin 2, D02KT92
1025(03).2i	Area (Ha): Area (m2): Description: County: Address:	0.01822 182.2 Community Dublin Grand Canal Embankment & footpath at Emmet Bridge, Dublin 8	Dublin City Council, Civic Offices, Wood Quay, Dublin 8, D08 RF3F  Waterways Ireland, 2 Sligo Road, Enniskillen, Co. Fermanagh, BT747JY	None	Owner(s)  Eircom Limited, Eir Network Management Centre, 2022 Bianconi Avenue, Citywest Business Campus, Dublin 24, D24HX03

#### **Lands Being Temporarily Acquired**

Number on		, Description, and situation of land	Owners or Reputed Owners	Lessees or Reputed Lessees	Occupiers
map deposited at NTA		<b>,</b> ,	•	•	•
1025(03).2i (cont'd)	Area (Ha): Area (m2): Description: County: Address:	0.01822 182.2 Community Dublin Grand Canal Embankment & footpath at Emmet Bridge, Dublin 8			Electricity Supply Board, ESB Head Office, 27 Fitzwilliam Street Lower, Dublin 2, D02KT92
1025(04).2z	Area (Ha): Area (m2): Description: County: Address:	0.00075 7.5 Airspace Dublin Grand Canal Embankment & footpath at Emmet Bridge, Dublin 8 Temporary acquisition of airspace from a level of 20.5m above Ordnance Datum Malin Head and above. Shown as hatched area on deposit map.	Dublin City Council, Civic Offices, Wood Quay, Dublin 8, D08 RF3F	None	Owner(s)
			Waterways Ireland, 2 Sligo Road, Enniskillen, Co. Fermanagh, BT747JY		Eircom Limited, Eir Network Management Centre, 2022 Bianconi Avenue, Citywest Business Campus, Dublin 24, D24HX03

#### **Lands Being Temporarily Acquired**

Number on	Quantity	, Description, and situation of land	Owners or Reputed Owners	Lessees or Reputed Lessees	Occupiers
map deposited at NTA					
1025(04).2z (cont'd)	Area (Ha): Area (m2): Description: County: Address:	0.00075 7.5 Airspace Dublin Grand Canal Embankment & footpath at Emmet Bridge, Dublin 8 Temporary acquisition of airspace from a level of 20.5m above Ordnance Datum Malin Head and above. Shown as hatched area on deposit map.			Electricity Supply Board, ESB Head Office, 27 Fitzwilliam Street Lower, Dublin 2, D02KT92
1025(07).2i	Area (Ha): Area (m2): Description: County: Address:	0.00865 86.5 Community Dublin Grand Canal Embankment & footpath at Emmet Bridge, Dublin 8	Dublin City Council, Civic Offices, Wood Quay, Dublin 8, D08 RF3F  Waterways Ireland, 2 Sligo Road, Enniskillen, Co. Fermanagh, BT747JY	None	Owner(s)  Eircom Limited, Eir Network Management Centre, 2022 Bianconi Avenue, Citywest Business Campus, Dublin 24, D24HX03

#### **Lands Being Temporarily Acquired**

Number on	Quantity	, Description, and situation of land	Owners or Reputed Owners	Lessees or Reputed Lessees	Occupiers
map deposited at					
NTA					
1025(07).2i (cont'd)	Area (Ha): Area (m2): Description: County: Address:	0.00865 86.5 Community Dublin Grand Canal Embankment & footpath at Emmet Bridge, Dublin 8			Electricity Supply Board, ESB Head Office, 27 Fitzwilliam Street Lower, Dublin 2, D02KT92
1025(08).2z	Area (Ha): Area (m2): Description: County: Address:	0.00162 16.2 Airspace Dublin Grand Canal Embankment & footpath at Emmet Bridge, Dublin 8 Temporary acquisition of airspace from a level of 20.5m above Ordnance Datum Malin Head and above. Shown as hatched area on deposit map.	Dublin City Council, Civic Offices, Wood Quay, Dublin 8, D08 RF3F	None	Owner(s)
			Waterways Ireland, 2 Sligo Road, Enniskillen, Co. Fermanagh, BT747JY		Eircom Limited, Eir Network Management Centre, 2022 Bianconi Avenue, Citywest Business Campus, Dublin 24, D24HX03

#### **Lands Being Temporarily Acquired**

Number on	Quantity,	Description, and situation of land	Owners or Reputed Owners	Lessees or Reputed Lessees	Occupiers
map deposited at NTA					
1025(08).2z (cont'd)	Area (Ha): Area (m2): Description: County: Address:	0.00162 16.2 Airspace Dublin Grand Canal Embankment & footpath at Emmet Bridge, Dublin 8 Temporary acquisition of airspace from a level of 20.5m above Ordnance Datum Malin Head and above. Shown as hatched area on deposit map.			Electricity Supply Board, ESB Head Office, 27 Fitzwilliam Street Lower, Dublin 2, D02KT92
1025(09).2i	Area (Ha): Area (m2): Description: County: Address:	0.02774 277.4 Community Dublin Emmet Bridge, Dublin 8	Dublin City Council, Civic Offices, Wood Quay, Dublin 8, D08 RF3F  Waterways Ireland, 2 Sligo Road, Enniskillen, Co. Fermanagh, BT747JY	None	Owner(s)  Eircom Limited, Eir Network Management Centre, 2022 Bianconi Avenue, Citywest Business Campus, Dublin 24, D24HX03

#### **Lands Being Temporarily Acquired**

Number on map deposited at NTA	Quantity,	Description, and situation of land	Owners or Reputed Owners	Lessees or Reputed Lessees	Occupiers
1025(09).2i (cont'd)	Area (Ha): Area (m2): Description: County: Address:	0.02774 277.4 Community Dublin Emmet Bridge, Dublin 8			Electricity Supply Board, ESB Head Office, 27 Fitzwilliam Street Lower, Dublin 2, D02KT92
1025(12).2i	Area (Ha): Area (m2): Description: County: Address:	0.00125 12.5 Community Dublin Grand Canal Embankment & footpath at Emmet Bridge, Dublin 8	Dublin City Council, Civic Offices, Wood Quay, Dublin 8, D08 RF3F	None	Owner(s)
			Waterways Ireland, 2 Sligo Road, Enniskillen, Co. Fermanagh, BT747JY		Eircom Limited, Eir Network Management Centre, 2022 Bianconi Avenue, Citywest Business Campus, Dublin 24, D24HX03

#### **Lands Being Temporarily Acquired**

Number on	Quantity	, Description, and situation of land	Owners or Reputed Owners	<b>Lessees or Reputed Lessees</b>	Occupiers
map deposited at NTA					
1025(12).2i (cont'd)	Area (Ha): Area (m2): Description: County: Address:	0.00125 12.5 Community Dublin Grand Canal Embankment & footpath at Emmet Bridge, Dublin 8			Electricity Supply Board, ESB Head Office, 27 Fitzwilliam Street Lower, Dublin 2, D02KT92
1025(13).2z	Area (Ha): Area (m2): Description: County: Address:	0.00117 11.7 Airspace Dublin Grand Canal Embankment & footpath at Emmet Bridge, Dublin 8 Temporary acquisition of airspace from a level of 20.5m above Ordnance Datum Malin Head and above. Shown as hatched area on deposit map.	Dublin City Council, Civic Offices, Wood Quay, Dublin 8, D08 RF3F	None	Owner(s)
			Waterways Ireland, 2 Sligo Road, Enniskillen, Co. Fermanagh, BT747JY		Eircom Limited, Eir Network Management Centre, 2022 Bianconi Avenue, Citywest Business Campus, Dublin 24, D24HX03

#### **Lands Being Temporarily Acquired**

Number on	Quantity,	Description, and situation of land	Owners or Reputed Owners	Lessees or Reputed Lessees	Occupiers
map deposited at NTA					
1025(13).2z (cont'd)	Area (Ha): Area (m2): Description: County: Address:	0.00117 11.7 Airspace Dublin Grand Canal Embankment & footpath at Emmet Bridge, Dublin 8 Temporary acquisition of airspace from a level of 20.5m above Ordnance Datum Malin Head and above. Shown as hatched area on deposit map.			Electricity Supply Board, ESB Head Office, 27 Fitzwilliam Street Lower, Dublin 2, D02KT92
1026(1).2f	Area (Ha): Area (m2): Description: County: Address:	0.01251 125.1 Recreational Dublin Green area at St. Patricks Court, Clanbrassil Street Lower, Dublin 8	Dublin City Council, Civic Offices, Wood Quay, Dublin 8, D08 RF3F	None	Owner(s)  The Wine Pair, 79 Clanbrassil Street Lower, Dublin 8, D08K516

#### **Lands Being Temporarily Acquired**

Number on	Quantity,	Description, and situation of land	Owners or Reputed Owners	Lessees or Reputed Lessees	Occupiers
map					
deposited at					
NTA					
1026(2).2f	Area (Ha):	0.00500	Dublin City Council,	None	Owner(s)
	Area (m2):	50.0	Civic Offices,		
	Description:	Recreational	Wood Quay,		
	County:	Dublin	Dublin 8,		
	Address:	Green area at St. Patricks Court,	D08 RF3F		
		Clanbrassil Street Lower, Dublin 8			
					The Wine Pair,
					79 Clanbrassil Street Lower,
					Dublin 8,
					D08K516
1020(1) 2	A (77)	0.00000	D. I.I. Giv. G II	N	
1028(1).2a	Area (Ha):	0.03029	Dublin City Council,	None	Owner(s)
	Area (m2):	302.9	Civic Offices,		
	Description:	Access Road	Wood Quay,		
	County:	Dublin	Dublin 8,		
	Address:	Car Parking area adjacent St. Vincent	D08 RF3F		
		Street South, Dublin 8			

#### **Lands Being Temporarily Acquired**

Number on	Quantity,	Description, and situation of land	Owners or Reputed Owners	Lessees or Reputed Lessees	Occupiers
map					
deposited at					
NTA					
1028(1).2a	Area (Ha):	0.03029			Eircom Limited,
(cont'd)	Area (m2):	302.9			Eir Network Management
	Description:	Access Road			Centre,
	County:	Dublin			2022 Bianconi Avenue,
	Address:	Car Parking area adjacent St. Vincent			Citywest Business Campus,
		Street South, Dublin 8			Dublin 24,
					D24HX03
					Electricity Supply Board,
					ESB Head Office,
					27 Fitzwilliam Street Lower,
					Dublin 2,
					D02KT92



### **SCHEDULE**

### PART III (SECTION A)

Description of public rights of way to be extinguished

Description of public rights of way to be extinguished

Reference	Description
	NONE SUCH



#### **SCHEDULE**

### PART III (SECTION B)

Description of public rights of way to be restricted or otherwise interfered with

#### SCHEDULE PART III (SECTION B)

Description of public rights of way to be restricted or otherwise interfered with

Reference	Description
BA	All rights of vehicular traffic (except pedal cycles and other bicycles and emergency vehicles) over that section of the public right of way on Poddle Park, Kimmage, (at the junction with Ravensdale Park) in the County of Dublin and between the lines BA1 and BA2, shown coloured green on the deposit map reference 0011-DM-0001.
BB	All rights of vehicular traffic (except pedal cycles and other bicycles and emergency vehicles) over that section of the public right of way on Derravaragh Road, Kimmage (at southern side of the junction with Corrib Road) in the County of Dublin and between the lines BB1 and BB2, shown coloured green on the deposit map reference 0011-DM-0002.



Reference	Description	Owners or Reputed Owners of the Right to be Acquired
CA	All private rights within the area shaded orange and labelled 'CA' on the	Artybaker,
	deposit map reference 0011-DM-0003 associated with plot reference	161 Kimmage Road Lower,
	1001(1).1a as described in Part I of the Schedule.	Terenure,
		Dublin 6W,
		D6WV201
		Electricity Supply Board,
		ESB Head Office,
		27 Fitzwilliam Street Lower,
		Dublin 2,
		D02KT92
		Emerald Invest AB,
		c/o Chris Van Der Lee & Associates Solicitors,
		9-10 Eustace Street,
		Dublin 2
		Fund Star Properties Ltd.,
		1 Terenure Place,
		Terenure,
		Dublin 6W

Reference	Description	Owners or Reputed Owners of the Right to be Acquired
CA	All private rights within the area shaded orange and labelled 'CA' on the	HBN Design Ltd.,
(cont'd)	deposit map reference 0011-DM-0003 associated with plot reference	94 Annamoe Terrace,
	1001(1).1a as described in Part I of the Schedule.	Cabra,
		Dublin 7,
		D07Y393
		Jian Yong Pan,
		93 The Maltings,
		Bray,
		Co. Wicklow
		Jumbo Wok,
		7 Sundrive Road,
		Dublin 12,
		D12FH36
		Kimmage Hardware,
		c/o Michael Doyle & John Pullen,
		9 Sundrive Road,
		Harolds Cross,
		Dublin 12,
		D12FH36

Reference	Description	Owners or Reputed Owners of the Right to be Acquired
CA	All private rights within the area shaded orange and labelled 'CA' on the	Mr. Camillus Slevin,
(cont'd)	deposit map reference 0011-DM-0003 associated with plot reference	Glebe,
	1001(1).1a as described in Part I of the Schedule.	Rathmoylon,
		Co. Meath
		Mr. Greg Muldowney,
		Gallery Art A Tac,
		23 Sundrive Road,
		Kimmage,
		Dublin 12
		Mr. Hugh McCarthy,
		Hugh Mccarthy & Associates,
		163 Kimmage Road Lower,
		Dublin 6w,
		D6WF512
		Mr. Kenneth Lawford,
		5 Sundrive Road,
		Dublin 12

Reference	Description	Owners or Reputed Owners of the Right to be Acquired
CA	All private rights within the area shaded orange and labelled 'CA' on the	Mr. Michael Hayes,
(cont'd)	deposit map reference 0011-DM-0003 associated with plot reference	Michael Hayes & Co.,
	1001(1).1a as described in Part I of the Schedule.	1 Sundrive Road,
		Dublin 12,
		D12FEX6
		Mr. Peter Doyle,
		9 Sundrive Road,
		Crumlin,
		Dublin 12
		Mr. Richard Hogan,
		9 Eaton Road,
		Terenure,
		Dublin 6
		Mrs. Mary Lawford,
		5 Sundrive Road,
		Dublin 12

Reference	Description	Owners or Reputed Owners of the Right to be Acquired
CA	All private rights within the area shaded orange and labelled 'CA' on the	Naturhouse Health Ltd.,
(cont'd)	deposit map reference 0011-DM-0003 associated with plot reference	165 Kimmage Road Lower,
	1001(1).1a as described in Part I of the Schedule.	Kimmage,
		Dublin 6W,
		D6W HH57
		Nedmac Property Management Ltd.,
		4 South Great George's Street,
		Dublin 2
		New York Pressing and Cleaning Co. Ltd,
		Trinity House,
		Charleston Road,
		Ranelagh,
		Dublin 6,
		D06C8X4
		Paddy Power Betfair Ltd.,
		Betfair,
		Power Tower Unit 1-4,
		Belfield Office Park,
		Beech Hill Road,
		Clonskeagh,
		Dublin 4,
		D04V972

Reference	Description	Owners or Reputed Owners of the Right to be Acquired
CA	All address of the Called Annual and Language and Late 11 (10 All and a	O' B'as I's
CA	All private rights within the area shaded orange and labelled 'CA' on the	Qiu Ping Lin,
(cont'd)	deposit map reference 0011-DM-0003 associated with plot reference	93 The Maltings,
	1001(1).1a as described in Part I of the Schedule.	Bray,
		Co. Wicklow
		Rickyna Hair Salon,
		5 Sundrive Road,
		Harolds Cross,
		Dublin 12,
		D12VCW0
		Semone Eppel,
		c/o 11 & 13 Sundrive Road,
		Dublin 12
		Sherry Fitzgerald,
		3 Sundrive Road,
		Dublin 12,
		D12V9HV
		D121/111

Reference	Description	Owners or Reputed Owners of the Right to be Acquired
CA	All private rights within the area shaded orange and labelled 'CA' on the	Signature Trustee Services Ltd.,
(cont'd)	deposit map reference 0011-DM-0003 associated with plot reference	Father Mathew Hall,
	1001(1).1a as described in Part I of the Schedule.	131 Church Street,
		Dublin 7
		Sue Ryder Foundation (Ireland) CLG,
		Sue Ryder House,
		Ballyroan,
		Portlaoise,
		Co. Laois
		The Estate of Joy Ordman, deceased,
		c/o Shoshana Khan & Semone Eppel,
		1 Hive Road,
		Bushy Heath,
		Hearts,
		London,
		WD23 1JG
		The Occupier,
		1st Floor,
		163 Kimmage Road Lower,
		Kimmage,
		Dublin 6W

Reference	Description	Owners or Reputed Owners of the Right to be Acquired
CA	All private rights within the area shaded orange and labelled 'CA' on the	The Occupier,
(cont'd)	deposit map reference 0011-DM-0003 associated with plot reference	1st Floor,
(cont a)		
	1001(1).1a as described in Part I of the Schedule.	167 Kimmage Road Lower,
		Dublin 6W
		The Occupier,
		1st Floor,
		3 Sundrive Road,
		Harolds Cross,
		Dublin 12
		The Occupier,
		1st Floor,
		9 Sundrive Road,
		Harolds Cross,
		Dublin 12
		The Occupier,
		2nd Floor,
		163 Kimmage Road Lower,
		Kimmage,
		Dublin 6W

Reference	Description	Owners or Reputed Owners of the Right to be Acquired
CA	All private rights within the area shaded orange and labelled 'CA' on the	The Occupier,
(cont'd)	deposit map reference 0011-DM-0003 associated with plot reference	2nd Floor,
	1001(1).1a as described in Part I of the Schedule.	167 Kimmage Road Lower,
		Dublin 6W
		The Occupier,
		2nd Floor,
		3 Sundrive Road,
		Harolds Cross,
		Dublin 12
		The Occupier,
		2nd Floor,
		9 Sundrive Road,
		Harolds Cross,
		Dublin 12
		The Occupier,
		5a Sundrive Road,
		Dublin 12,
		D12KV44

Reference	Description	Owners or Reputed Owners of the Right to be Acquired
CA	All private rights within the area shaded orange and labelled 'CA' on the	The Occupier,
(cont'd)	deposit map reference 0011-DM-0003 associated with plot reference	5b Sundrive Road,
	1001(1).1a as described in Part I of the Schedule.	Dublin 12,
		D12WR94
		The Occupier,
		Apartment 1,
		11 Sundrive Road,
		Dublin 12
		The Occupier,
		Apartment 1,
		13 Sundrive Road,
		Dublin 12
		The Occupier,
		Apartment 2,
		11 Sundrive Road,
		Dublin 12

Reference	Description	Owners or Reputed Owners of the Right to be Acquired
CA	All private rights within the area shaded orange and labelled 'CA' on the	The Occupier,
(cont'd)	deposit map reference 0011-DM-0003 associated with plot reference	Apartment 2,
	1001(1).1a as described in Part I of the Schedule.	13 Sundrive Road,
		Dublin 12
		The Occupier,
		Flat 1,
		161 Kimmage Road Lower,
		Dublin 6w,
		D6WEE36
		The Occupier,
		Flat 1,
		165 Kimmage Road Lower,
		Dublin 6w,
		D6WCP80
		The Occupier,
		Flat 1,
		7 Sundrive Road,
		Dublin 12

Reference	Description	Owners or Reputed Owners of the Right to be Acquired
CA	All private rights within the area shaded orange and labelled 'CA' on the	The Occupier,
(cont'd)	deposit map reference 0011-DM-0003 associated with plot reference	Flat 2,
	1001(1).1a as described in Part I of the Schedule.	161 Kimmage Road Lower,
		Dublin 6w,
		D6WH932
		The Occupier,
		Flat 2,
		165 Kimmage Road Lower,
		Dublin 6w,
		D6WVW25
		The Occupier,
		Flat 2,
		7 Sundrive Road,
		Dublin 12
		The Occupier,
		Flat 3,
		161 Kimmage Road Lower,
		Dublin 6w,
		D6WV201

Reference	Description	Owners or Reputed Owners of the Right to be Acquired
CA	All private rights within the area shaded orange and labelled 'CA' on the	The Occupier,
(cont'd)	deposit map reference 0011-DM-0003 associated with plot reference	Flat 3,
	1001(1).1a as described in Part I of the Schedule.	7 Sundrive Road,
		Dublin 12
		The Occupier,
		Flat 4,
		161 Kimmage Road Lower,
		Dublin 6w,
		D6WY449
		The Occupier,
		Flat 4,
		7 Sundrive Road,
		Dublin 12
		The Occupier,
		Ground Floor Retail Unit,
		163 Kimmage Road Lower,
		Kimmage,
		Dublin 6W

Reference	Description	Owners or Reputed Owners of the Right to be Acquired
CA	All private rights within the area shaded orange and labelled 'CA' on the	The Occupier,
(cont'd)	deposit map reference 0011-DM-0003 associated with plot reference	Ground Floor Retail Unit,
,	1001(1).1a as described in Part I of the Schedule.	167 Kimmage Road Lower,
		Dublin 6w
		Venus Hair Salon,
		1 Sundrive Road,
		Dublin 12,
		D12FEX6
СВ	All private rights within the area shaded orange and labelled 'CB' on the	Anne O'Flaherty,
	deposit map reference 0011-DM-0004 associated with plot reference	28 Greenmount Close,
	1019(1).1a as described in Part I of the Schedule.	Dublin 6W,
		D6WKV12
		Electricity Supply Board,
		ESB Head Office,
		27 Fitzwilliam Street Lower,
		Dublin 2,
		D02KT92

Reference	Description	Owners or Reputed Owners of the Right to be Acquired
СВ	All private rights within the area shaded orange and labelled 'CB' on the	The Trustees of the Congregation of the Religious Sisters of Charity,
(cont'd)	deposit map reference 0011-DM-0004 associated with plot reference	Saint Mary's,
	1019(1).1a as described in Part I of the Schedule.	15 Gilford Road,
		Sandymount
		Dublin 4,
		D04 X337

Reference	Description	Owners or Reputed Owners of the Right to be Acquired
СВ	All private rights within the area shaded orange and labelled 'CB' on the	Ervia,
(cont'd)	deposit map reference 0011-DM-0004 associated with plot reference	Colvill House,
	1019(1).1a as described in Part I of the Schedule.	24-26 Talbot Street,
		Dublin 1,
		D01NP86
		Focus Housing Association CLG,
		9-12 High Street,
		Dublin 8,
		D08 E1W0
		Glen Zhang,
		21 Greenmount Close,
		Churchtown,
		Dublin 6W,
		D6WKF21
		Li Zhang,
		21 Greenmount Close,
		Harold's Cross Road,
		Dublin 6W,
		D6WKF21

Reference	Description	Owners or Reputed Owners of the Right to be Acquired
СВ	All private rights within the area shaded orange and labelled 'CB' on the	Ms. Anna B. O'Connor,
(cont'd)	deposit map reference 0011-DM-0004 associated with plot reference	18 Greenmount Close,
	1019(1).1a as described in Part I of the Schedule.	Dublin 6w,
		D6WTW29
		Ms. Carla Cametto,
		17 Greenmount Close,
		Dublin 6w,
		D6WDT21
		The Occupier,
		1 Greenmount Close,
		Dublin 6w,
		D6WK640
		The Occupier,
		10 Greenmount Close,
		Dublin 6w,
		D6WN886
		D6WN886

Description	Owners or Reputed Owners of the Right to be Acquired
All private rights within the area shaded orange and labelled 'CB' on the	The Occupier,
deposit map reference 0011-DM-0004 associated with plot reference	11 Greenmount Close,
1019(1).1a as described in Part I of the Schedule.	Dublin 6w,
	D6WXK60
	The Occupier,
	12 Greenmount Close,
	Dublin 6w,
	D6WTV00
	The Occupier,
	13 Greenmount Close,
	Dublin 6w,
	D6WC932
	The Occupier,
	14 Greenmount Close,
	Dublin 6w,
	D6WAP59
	All private rights within the area shaded orange and labelled 'CB' on the deposit map reference 0011-DM-0004 associated with plot reference

Reference	Description	Owners or Reputed Owners of the Right to be Acquired
CB	All private rights within the area shaded orange and labelled 'CB' on the	The Occupier,
(cont'd)	deposit map reference 0011-DM-0004 associated with plot reference	15 Greenmount Close,
	1019(1).1a as described in Part I of the Schedule.	Dublin 6w,
		D6WA338
		The Occupier,
		16 Greenmount Close,
		Dublin 6w,
		D6WPT91
		The Occupier,
		19 Greenmount Close,
		Dublin 6w,
		D6WNR74
		The Occupier,
		2 Greenmount Close,
		Dublin 6w,
		D6WPP26

Il private rights within the area shaded orange and labelled 'CB' on the eposit map reference 0011-DM-0004 associated with plot reference	The Occupier,
enosit man reference 0011-DM-0004 associated with plot reference	
posit map reference our r-bwr-000+ associated with plot reference	20 Greenmount Close,
019(1).1a as described in Part I of the Schedule.	Dublin 6w,
	D6WPK54
	The Occupier,
	22 Greenmount Close,
	Dublin 6w,
	D6WP440
	The Occupier,
	23 Greenmount Close,
	Dublin 6w,
	D6WX097
	The Occupier,
	24 Greenmount Close,
	Dublin 6w,
	D6WXK84

Reference	Description	Owners or Reputed Owners of the Right to be Acquired
CB	All private rights within the area shaded orange and labelled 'CB' on the	The Occupier,
(cont'd)	deposit map reference 0011-DM-0004 associated with plot reference	25 Greenmount Close,
	1019(1).1a as described in Part I of the Schedule.	Dublin 6w,
		D6WHW58
		The Occupier,
		26 Greenmount Close,
		Dublin 6w,
		D6WKH66
		The Occupier,
		27 Greenmount Close,
		Dublin 6w,
		D6WTD68
		The Occupier,
		3 Greenmount Close,
		Dublin 6w,
		D6WN261
		DOWINZOI

	Owners or Reputed Owners of the Right to be Acquired
All private rights within the area shaded orange and labelled 'CB' on the	The Occupier,
deposit map reference 0011-DM-0004 associated with plot reference	4 Greenmount Close,
1019(1).1a as described in Part I of the Schedule.	Dublin 6w,
	D6WT990
	The Occupier,
	5 Greenmount Close,
	Dublin 6w,
	D6WRY67
	The Occupier,
	6 Greenmount Close,
	Dublin 6w,
	D6WY019
	The Occupier,
	7 Greenmount Close,
	Dublin 6w,
	D6WFX96
	deposit map reference 0011-DM-0004 associated with plot reference

Reference	Description	Owners or Reputed Owners of the Right to be Acquired
СВ	All private rights within the area shaded orange and labelled 'CB' on the	The Occupier,
(cont'd)	deposit map reference 0011-DM-0004 associated with plot reference	8 Greenmount Close,
	1019(1).1a as described in Part I of the Schedule.	Dublin 6w,
		D6WX510
		The Occupier,
		9 Greenmount Close,
		Dublin 6w,
		D6WYR84
CC	All private rights within the area shaded orange and labelled 'CC' on the	Marie Feely (Trustee),
	deposit map reference 0011-DM-0004 associated with plot reference	The Sisters of St. Clare,
	1020(1).1a as described in Part I of the Schedule.	St. Clare's Convent,
		Harolds Cross,
		Dublin 6
		Patricia Rogers (Trustee),
		The Sisters of St. Clare,
		St. Clare's Convent,
		Harolds Cross,
		Dublin 6

Reference	Description	Owners or Reputed Owners of the Right to be Acquired
CC	All private rights within the area shaded orange and labelled 'CC' on the	Roslyn McCabe (Trustee),
(cont'd)	deposit map reference 0011-DM-0004 associated with plot reference	The Sisters of St. Clare,
, ,	1020(1).1a as described in Part I of the Schedule.	St. Clare's Convent,
		Harolds Cross,
		Dublin 6
		Trustees of St. Clare's Convent National School,
		Harolds Cross,
		Dublin 6,
		D6WWC86
CD	All private rights within the area shaded orange and labelled 'CD' on the	Eircom Limited,
	deposit map reference 0011-DM-0005 associated with plot reference	Eir Network Management Centre,
	1021(1).1c as described in Part I of the Schedule.	2022 Bianconi Avenue,
		Citywest Business Campus,
		Dublin 24,
		D24HX03
		Electricity Supply Board,
		Two Gateway,
		East Wall Road,
		Dublin 3,
		D03 A995

Reference	Description	Owners or Reputed Owners of the Right to be Acquired
CD	All private rights within the area shaded orange and labelled 'CD' on the	Gordon's Fuels,
(cont'd)	deposit map reference 0011-DM-0005 associated with plot reference	Clanbrassil Street Upper,
	1021(1).1c as described in Part I of the Schedule.	Dublin 8,
		D08R6TR
		Mr. Barra Gordan,
		32A Clanbrassil Street Upper,
		Dublin 8
CE	All private rights within the area shaded orange and labelled 'CE' on the	Eircom Limited,
	deposit map reference 0011-DM-0005 associated with plot reference	Eir Network Management Centre,
	1022(1).1a as described in Part I of the Schedule.	2022 Bianconi Avenue,
		Citywest Business Campus,
		Dublin 24,
		D24HX03
		Electricity Supply Board,
		ESB Head Office,
		27 Fitzwilliam Street Lower,
		Dublin 2,
		D02KT92

Reference	Description	Owners or Reputed Owners of the Right to be Acquired
CF	All private rights within the area shaded orange and labelled 'CF' on the	Eircom Limited,
CI	deposit map reference 0011-DM-0005 associated with plot reference	Eir Network Management Centre,
	1025(05).1i as described in Part I of the Schedule.	2022 Bianconi Avenue,
	1025(05).11 as described in 1 art 1 of the Schedule.	Citywest Business Campus,
		Dublin 24,
		D24HX03
		D24HX03
		Electricity Supply Board,
		ESB Head Office,
		27 Fitzwilliam Street Lower,
		Dublin 2,
		D02KT92
		BOZKI)Z
CG	All private rights within the area shaded orange and labelled 'CG' on the	Eircom Limited,
	deposit map reference 0011-DM-0005 associated with plot reference	Eir Network Management Centre,
	1025(01).1i as described in Part I of the Schedule.	2022 Bianconi Avenue,
		Citywest Business Campus,
		Dublin 24,
		D24HX03
		Electricity Supply Board,
		ESB Head Office,
		27 Fitzwilliam Street Lower,
		Dublin 2,
		D02KT92

Reference	Description	Owners or Reputed Owners of the Right to be Acquired
СН	All private rights within the area shaded orange and labelled 'CH' on the	Eircom Limited,
	deposit map reference 0011-DM-0005 associated with plot reference	Eir Network Management Centre,
	1025(10).1i as described in Part I of the Schedule.	2022 Bianconi Avenue,
		Citywest Business Campus,
		Dublin 24,
		D24HX03
		Electricity Supply Board,
		ESB Head Office,
		27 Fitzwilliam Street Lower,
		Dublin 2,
		D02KT92



### **SCHEDULE**

### PART IV (SECTION B)

Reference	Description	Owners or Reputed Owners of the Right to be Restricted or Otherwise Interfered With
	NONE SUCH	



### **SCHEDULE**

### PART IV (SECTION C)

Reference	Description	Owners or Reputed Owners of the Right to be Temporarily Restricted or Otherwise Interfered With
EA	All private rights within the area shaded blue and labelled 'EA' on the	The Trustees of the Congregation of the Religious Sisters of Charity,
(cont'd)	deposit map reference 0011-DM-0004 associated with plot reference	Saint Mary's,
	1019(3).2a as described in Part II of the Schedule.	15 Gilford Road,
		Sandymount
		Dublin 4,
		D04 X337

Reference	Description	Owners or Reputed Owners of the Right to be Temporarily Restricted or Otherwise Interfered With
EA	All private rights within the area shaded blue and labelled 'EA' on the	Glen Zhang,
(cont'd)	deposit map reference 0011-DM-0004 associated with plot reference	21 Greenmount Close,
,	1019(3).2a as described in Part II of the Schedule.	Churchtown,
		Dublin 6W,
		D6WKF21
		Li Zhang,
		21 Greenmount Close,
		Harold's Cross Road,
		Dublin 6W,
		D6WKF21
		Ms. Anna B. O'Connor,
		18 Greenmount Close,
		Dublin 6w,
		D6WTW29
		Ms. Carla Cametto,
		17 Greenmount Close,
		Dublin 6w,
		D6WDT21

All private rights within the area shaded blue and labelled 'EA' on the	Restricted or Otherwise Interfered With
All private rights within the area shaded blue and labelled 'EA' on the	
The provided rights within the tirea shaded error and racented 217 on the	The Occupier,
deposit map reference 0011-DM-0004 associated with plot reference	1 Greenmount Close,
1019(3).2a as described in Part II of the Schedule.	Dublin 6w,
	D6WK640
	The Occupier,
	10 Greenmount Close,
	Dublin 6w,
	D6WN886
	The Occupier,
	11 Greenmount Close,
	Dublin 6w,
	D6WXK60
	The Occupier,
	12 Greenmount Close,
	Dublin 6w,
	D6WTV00
	1019(3).2a as described in Part II of the Schedule.

Reference	Description	Owners or Reputed Owners of the Right to be Temporarily Restricted or Otherwise Interfered With
EA	All private rights within the area shaded blue and labelled 'EA' on the	The Occupier,
(cont'd)	deposit map reference 0011-DM-0004 associated with plot reference	13 Greenmount Close,
	1019(3).2a as described in Part II of the Schedule.	Dublin 6w,
		D6WC932
		The Occupier,
		14 Greenmount Close,
		Dublin 6w,
		D6WAP59
		The Occupier,
		15 Greenmount Close,
		Dublin 6w,
		· ·
		D6WA338
		The Occupier,
		16 Greenmount Close,
		Dublin 6w,
		D6WPT91

Reference	Description	Owners or Reputed Owners of the Right to be Temporarily Restricted or Otherwise Interfered With
EA	All private rights within the area shaded blue and labelled 'EA' on the	The Occupier,
(cont'd)	deposit map reference 0011-DM-0004 associated with plot reference	19 Greenmount Close,
	1019(3).2a as described in Part II of the Schedule.	Dublin 6w,
		D6WNR74
		The Occupier,
		2 Greenmount Close,
		Dublin 6w,
		D6WPP26
		The Occupier,
		20 Greenmount Close,
		Dublin 6w,
		D6WPK54
		The Occupier,
		22 Greenmount Close,
		Dublin 6w,
		D6WP440

Reference	Description	Owners or Reputed Owners of the Right to be Temporarily
		Restricted or Otherwise Interfered With
EA	All private rights within the area shaded blue and labelled 'EA' on the	The Occupier,
(cont'd)	deposit map reference 0011-DM-0004 associated with plot reference	23 Greenmount Close,
	1019(3).2a as described in Part II of the Schedule.	Dublin 6w,
		D6WX097
		The Occupier,
		24 Greenmount Close,
		Dublin 6w,
		D6WXK84
		The Occupier,
		25 Greenmount Close,
		Dublin 6w,
		D6WHW58
		The Occupier,
		26 Greenmount Close,
		Dublin 6w,
		D6WKH66

Reference	Description	Owners or Reputed Owners of the Right to be Temporarily
		Restricted or Otherwise Interfered With
EA	All private rights within the area shaded blue and labelled 'EA' on the	The Occupier,
(cont'd)	deposit map reference 0011-DM-0004 associated with plot reference	27 Greenmount Close,
	1019(3).2a as described in Part II of the Schedule.	Dublin 6w,
		D6WTD68
		The Occupier,
		3 Greenmount Close,
		Dublin 6w,
		D6WN261
		The Occupier,
		4 Greenmount Close,
		Dublin 6w,
		D6WT990
		The Occupier,
		5 Greenmount Close,
		Dublin 6w,
		D6WRY67
		D6WRY6/

Description	Owners or Reputed Owners of the Right to be Temporarily
	Restricted or Otherwise Interfered With
All private rights within the area shaded blue and labelled 'EA' on the	The Occupier,
deposit map reference 0011-DM-0004 associated with plot reference	6 Greenmount Close,
1019(3).2a as described in Part II of the Schedule.	Dublin 6w,
	D6WY019
	The Occupier,
	7 Greenmount Close,
	Dublin 6w,
	D6WFX96
	The Occupier,
	8 Greenmount Close,
	Dublin 6w,
	D6WX510
	The Occupier,
	9 Greenmount Close,
	Dublin 6w,
	D6WYR84
	deposit map reference 0011-DM-0004 associated with plot reference

Reference	Description	Owners or Reputed Owners of the Right to be Temporarily
		Restricted or Otherwise Interfered With
EB	All private rights within the area shaded blue and labelled 'EB' on the	Eircom Limited,
	deposit map reference 0011-DM-0005 associated with plot reference	Eir Network Management Centre,
	1025(09).2i as described in Part II of the Schedule.	2022 Bianconi Avenue,
		Citywest Business Campus,
		Dublin 24,
		D24HX03
		Electricity Supply Board,
		ESB Head Office,
		27 Fitzwilliam Street Lower,
		Dublin 2,
		D02KT92
EC	All private rights within the area shaded blue and labelled 'EC' on the	Eircom Limited,
	deposit map reference 0011-DM-0005 associated with plot reference	Eir Network Management Centre,
	1025(08).2z as described in Part II of the Schedule.	2022 Bianconi Avenue,
		Citywest Business Campus,
		Dublin 24,
		D24HX03
		Electricity Supply Board,
		ESB Head Office,
		27 Fitzwilliam Street Lower,
		Dublin 2,
		D02KT92

Reference	Description	Owners or Reputed Owners of the Right to be Temporarily Restricted or Otherwise Interfered With
ED	All private rights within the area shaded blue and labelled 'ED' on the	Eircom Limited,
	deposit map reference 0011-DM-0005 associated with plot reference	Eir Network Management Centre,
	1025(07).2i as described in Part II of the Schedule.	2022 Bianconi Avenue,
		Citywest Business Campus,
		Dublin 24,
		D24HX03
		Electricity Supply Board,
		ESB Head Office,
		27 Fitzwilliam Street Lower,
		Dublin 2,
		D02KT92
EE	All private rights within the area shaded blue and labelled 'EE' on the	Eircom Limited,
	deposit map reference 0011-DM-0005 associated with plot reference	Eir Network Management Centre,
	1024(5).2g as described in Part II of the Schedule.	2022 Bianconi Avenue,
		Citywest Business Campus,
		Dublin 24,
		D24HX03
		Electricity Supply Board,
		ESB Head Office,
		27 Fitzwilliam Street Lower,
		Dublin 2,
		D02KT92


Reference	Description	Owners or Reputed Owners of the Right to be Temporarily Restricted or Otherwise Interfered With
EF	All private rights within the area shaded blue and labelled 'EF' on the	Eircom Limited,
	deposit map reference 0011-DM-0005 associated with plot reference	Eir Network Management Centre,
	1024(5).2g as described in Part II of the Schedule.	2022 Bianconi Avenue,
		Citywest Business Campus,
		Dublin 24,
		D24HX03
		Electricity Supply Board,
		ESB Head Office,
		27 Fitzwilliam Street Lower,
		Dublin 2,
		D02KT92
EG	All private rights within the area shaded blue and labelled 'EG' on the	Eircom Limited,
	deposit map reference 0011-DM-0005 associated with plot reference	Eir Network Management Centre,
	1024(6).2z as described in Part II of the Schedule.	2022 Bianconi Avenue,
		Citywest Business Campus,
		Dublin 24,
		D24HX03
		Electricity Supply Board,
		ESB Head Office,
		27 Fitzwilliam Street Lower,
		Dublin 2,
		D02KT92

Reference	Description	Owners or Reputed Owners of the Right to be Temporarily Restricted or Otherwise Interfered With
EH	All private rights within the area shaded blue and labelled 'EH' on the	Eircom Limited,
	deposit map reference 0011-DM-0005 associated with plot reference	Eir Network Management Centre,
	1025(04).2z as described in Part II of the Schedule.	2022 Bianconi Avenue,
		Citywest Business Campus,
		Dublin 24,
		D24HX03
		Electricity Supply Board,
		ESB Head Office,
		27 Fitzwilliam Street Lower,
		Dublin 2,
		D02KT92
EI	All private rights within the area shaded blue and labelled 'EI' on the	Eircom Limited,
	deposit map reference 0011-DM-0005 associated with plot reference	Eir Network Management Centre,
	1025(03).2i as described in Part II of the Schedule.	2022 Bianconi Avenue,
		Citywest Business Campus,
		Dublin 24,
		D24HX03
		Electricity Supply Board,
		ESB Head Office,
		27 Fitzwilliam Street Lower,
		Dublin 2,
		D02KT92

Reference	Description	Owners or Reputed Owners of the Right to be Temporarily Restricted or Otherwise Interfered With
EJ	All private rights within the area shaded blue and labelled 'EJ' on the	Eircom Limited,
	deposit map reference 0011-DM-0005 associated with plot reference	Eir Network Management Centre,
	1024(2).2g as described in Part II of the Schedule.	2022 Bianconi Avenue,
		Citywest Business Campus,
		Dublin 24,
		D24HX03
		Electricity Supply Board,
		ESB Head Office,
		27 Fitzwilliam Street Lower,
		Dublin 2,
		D02KT92
EK	All private rights within the area shaded blue and labelled 'EK' on the	Eircom Limited,
	deposit map reference 0011-DM-0005 associated with plot reference	Eir Network Management Centre,
	1024(2).2g as described in Part II of the Schedule.	2022 Bianconi Avenue,
		Citywest Business Campus,
		Dublin 24,
		D24HX03
		Electricity Supply Board,
		ESB Head Office,
		27 Fitzwilliam Street Lower,
		Dublin 2,
		D02KT92

Reference	Description	Owners or Reputed Owners of the Right to be Temporarily Restricted or Otherwise Interfered With
EL	All private rights within the area shaded blue and labelled 'EL' on the	Eircom Limited,
	deposit map reference 0011-DM-0005 associated with plot reference	Eir Network Management Centre,
	1025(13).2z as described in Part II of the Schedule.	2022 Bianconi Avenue,
		Citywest Business Campus,
		Dublin 24,
		D24HX03
		Electricity Supply Board,
		ESB Head Office,
		27 Fitzwilliam Street Lower,
		Dublin 2,
		D02KT92
EM	All private rights within the area shaded blue and labelled 'EM' on the	Eircom Limited,
	deposit map reference 0011-DM-0005 associated with plot reference	Eir Network Management Centre,
	1024(3).2z as described in Part II of the Schedule.	2022 Bianconi Avenue,
		Citywest Business Campus,
		Dublin 24,
		D24HX03
		Electricity Supply Board,
		ESB Head Office,
		27 Fitzwilliam Street Lower,
		Dublin 2,
		D02KT92

Reference	Description	Owners or Reputed Owners of the Right to be Temporarily
		Restricted or Otherwise Interfered With
EN	All private rights within the area shaded blue and labelled 'EN' on the	Eircom Limited,
	deposit map reference 0011-DM-0005 associated with plot reference	Eir Network Management Centre,
	1025(12).2i as described in Part II of the Schedule.	2022 Bianconi Avenue,
		Citywest Business Campus,
		Dublin 24,
		D24HX03
		Electricity Supply Board,
		ESB Head Office,
		27 Fitzwilliam Street Lower,
		Dublin 2,
		D02KT92



The official seal of the NTA was affixed hereto				
This	day of	, 2023 in presence of:		
Member of the Authority				



National Transport Authority Dún Scéine Harcourt Lane Dublin 2 D02 WT20



